

TECHNICAL ADVISORY COMMITTEE (TAC) AGENDA

DATE: Wednesday, December 4, 2024

TIME: 9:30 a.m.

PLACE: 301 Datura Street, West Palm Beach, FL 33401

Members of the public can join the meeting in person or virtually. For assistance joining the virtual meeting, please call 561-725-0800 or e-mail info@PalmBeachTPA.org.

1. **REGULAR ITEMS**

A. Call to Order and Roll Call

- B. Modifications to the Agenda
- C. MOTION TO APPROVE Minutes for October 2, 2024
- D. **General Public Comments**

Members of the public are invited to offer general comments unrelated to agenda items at this time. Public comments related to agenda items will be heard following staff presentation of the item. Comments may be submitted in the following ways:

- A written comment may be submitted at PalmBeachTPA.org/Comment-Form at any time prior to the commencement of the relevant agenda item.
- A verbal comment may be provided by a virtual attendee using the raise hand feature in the Zoom platform.
- A verbal and/or written comment may be provided by an in-person attendee submitting a comment card available at the welcome table.

The Chair may limit comments to 3 minutes or less depending on meeting attendance.

- E. Comments from the Chair and Member Comments
- F. TAC Liaison's Report

2. **ACTION ITEMS**

A. MOTION TO ELECT OFFICERS for the 2025 Calendar Year

> Pursuant to Section 4.3.B of the TPA's Operating Procedures, officers shall be elected annually at the last regularly scheduled meeting of the calendar year. The newly elected officers shall take office at the first meeting of the following calendar year.

B. MOTION TO RECOMMEND ADOPTION of the 2050 Long Range Transportation Plan

The Long Range Transportation Plan (LRTP) is the TPA's 25-year vision for transportation in Palm Beach County. The LRTP guides federal and state investment and decision-making towards the TPA's vision and is updated every five years. The draft 2050 LRTP update is available for review at PalmBeachTPA.org/LRTP.

C. <u>MOTION TO RECOMMEND ENDORSEMENT</u> of the FY 2026-2030 Draft Tentative Work Program

FDOT will present the FY 2026-2030 Draft Tentative Work Program (DTWP), which is the first review of the TPA's upcoming Transportation Improvement Program (TIP). Attached is the summary of TPA Priority Project updates. The full DTWP is available for review at PalmBeachTPA.org/TIP.

3. INFORMATION ITEMS

A. South Florida Regional Transportation Authority Transit Development Plan Update
South Florida Regional Transportation Authority (SFRTA) will present an update to
the 10-year Transit Development Plan (TDP), which is a transit provider's planning,
development, and operational guidance document and serves as a strategic blueprint
for meeting the mobility needs within a service area.

4. ADMINISTRATIVE ITEMS

- A. Governing Board Summary Points October 31, 2024
- B. FDOT Scheduling Report December 2024
- C. Next Meeting **February 5, 2025**
- D. Adjournment

NOTICE

In accordance with Section 286.0105, *F.S.*, if a person decides to appeal any decision made by the board, agency, or commission with respect to any matter considered at such meeting or hearing, they will need a record of the proceedings, and that, for such purposes, they may need to ensure that a verbatim record of the proceedings is made, which record includes the testimony and evidence upon which the appeal is to be based.

Public participation is solicited without regard to race, color, national origin, age, sex, religion, disability or family status. Persons who require special accommodations under the Americans with Disabilities Act or persons who require translation services for a meeting (free of charge) should contact Melissa Eble at 561-725-0813 or MEble@PalmBeachTPA.org at least five (5) business days in advance. Hearing impaired individuals are requested to telephone the Florida Relay System at #711.

Se solicita La participación del público, sin importar la raza, color, nacionalidad, edad, sexo, religión, incapacidad o estado familiar. Personas que requieran facilidades especiales bajo el Acta de Americanos con Discapacidad (Americans with Disabilities Act) o personas que requieren servicios de traducción (sin cargo alguno) deben contactar a Melissa Eble al teléfono 561-725-0813 o MEble@PalmBeachTPA.org por lo menos cinco días antes de la reunión. Si tiene problemas de audición, llamar al teléfono 711.



CHAIR

Natalie Crowley

City of Palm Beach Gardens *Alternate:* Giles Rhoads

Kametra Driver

City of Belle Glade Alternate: VACANT

Jim Bell

City of Boca Raton - Planning Alternate: Tamashbeen Rahman

Naresh Machavarapu

City of Boca Raton - Engineering Alternate: Pia Hansson-Nunoo

Andrew Meyer

City of Boynton Beach Alternate: Andrew Mack

Jason M. Kaufman

City of Delray Beach *Alternate:* Begona Krane

Jamie Brown

City of Lake Worth Beach *Alternate:* Troy Perry

Motasem Al-Turk

Palm Beach County - Engineering Alternate: Gary Dunmyer

Michael Giambrone

Palm Beach County - Airports

Alternate: Andrew Gamboa-Villamil

Bryan Davis

Palm Beach County - Planning Alternate: Kevin Fischer

Yash Nagal

Palm Tran

Alternate: Ira Dangleben

Aaron Hoffman

Port of Palm Beach *Alternate:* Carl Baker

Terrence Bailey

City of Riviera Beach *Alternate:* Roberto Travieso

Joyce Cai

School District of Palm Beach County

Alternate: Latoya Bunche

VICE CHAIR

Denise Malone

City of Greenacres Alternate: Gionni Gallier

Thomas Hernandez

Town of Jupiter

Alternate: Chang-Jen Lan

VACANT

Town of Lake Park Alternate: Anders Viane

Kim DeLaney

Treasure Coast Regional Planning Council

Alternate: Thomas Lanahan

JohnPaul O'Connor

City of Westlake

Alternate: Greg Langowski

Alex Hansen

City of West Palm Beach – Planning Alternate: Ana Maria Aponte

Jessica Keller

City of West Palm Beach - Engineering

Alternate: Kevin Volbrecht

Felipe Lofaso

Village of Palm Springs Alternate: Kim Glas-Castro

Christopher Marsh

Village of Royal Palm Beach Alternate: Bradford O'Brien

Jonathan Reinsvold

Village of Wellington Alternate: Tim Stillings

Kenny Wilson

FL Dept. of Health of Palm Beach County

Alternate: Janelle St. Ange

Loraine Cargill

South FL Regional Transportation Authority

Alternate: Vicki Gatanis

FDOT Non-Voting Advisor

Cesar Martinez

Florida Department of Transportation

Non-Voting Advisory Member

Alternate: Tony Norat

OFFICIAL MEETING MINUTES OF THE TECHNICAL ADVISORY COMMITTEE (TAC)

Wednesday, October 2, 2024

301 Datura Street, West Palm Beach, FL 33401 Meeting was also conducted virtually via Zoom.

These minutes are a summary of the meeting events and may not reflect all discussion that occurred. PDF versions of the agenda, backup material and presentations as well as audio recordings are available for review at PalmBeachTPA.org/TAC

1. **REGULAR ITEMS**

1.A. Call to Order and Roll Call

CHAIR CROWLEY called the meeting to order at 9:30 a.m.

The Recording Secretary called the roll. A quorum was present in-person as depicted in the table below.

Member	Roll Call	Member	Roll Call	Member	Roll Call
Jim Bell	Р	Kenny Wilson	Р	Anders Viane (Alt)	Α
Naresh Machavarapu	Р	Andrew Gamboa- Villamil (Alt)	Р	Thomas Lanahan (Alt)	Р
Jason M. Kaufman	Р	Bryan Davis	Р	Felipe Lofaso	Р
Denise Malone	Р	Ira Dangleben (Alt)	Р	Christopher Marsh	Р
Jamie Brown	Р	Aaron Hoffman	Р	Jonathan Reinsvold	Р
Terrence Bailey	Р	Joyce Cai	Р	Natalie Crowley	Р
JohnPaul O'Connor	Α	Loraine Cargill	Р	Gary Dunymer (Alt)	Р
Ana Maria Aponte (Alt)	Р	Thomas Hernandez	Р	Jessica Keller	Р
Andrew Mack (Alt)	Р	Kametra Driver	Р		

P = Present A = Absent

Modifications to the Agenda 1.B.

There were no modifications to the agenda.

1.C. <u>APPROVED</u> Minutes for September 4, 2024

MOTION to approve minutes for September 4, 2024 made by Andrew Mack seconded by Denise Malone and carried unanimously 24-0 as depicted in the table below.

Member	Vote	Member	Vote	Member	Vote
Jim Bell	Υ	Kenny Wilson	Y	Anders Viane (Alt)	Α
Naresh Machavarapu	Y	Andrew Gamboa- Villamil (Alt)	Y	Thomas Lanahan (Alt)	Y
Jason M. Kaufman	Y	Bryan Davis	Y	Felipe Lofaso	Υ
Denise Malone	Υ	Ira Dangleben (Alt)	Υ	Christopher Marsh	Y
Jamie Brown	Υ	Aaron Hoffman	Y	Jonathan Reinsvold	Y
Terrence Bailey	Υ	Joyce Cai	Υ	Natalie Crowley	Υ
JohnPaul O'Connor	Α	Loraine Cargill	Υ	Gary Dunymer (Alt)	Υ
Ana Maria Aponte (Alt)	Υ	Thomas Hernandez	Υ	Jessica Keller	Υ
Andrew Mack	Y	Kametra Driver	Υ		

Y = Yes N = No A = Absent ABST = Abstain

1.D. General Public Comments and Public Comments on Agenda Items

There were no public comments.

1.E. Comments from the Chair and Member Comments

There were no chair and member comments.

1.F. TAC Liaison's Report

ANDREW UHLIR, Deputy Director of Programs, reviewed key items from the Liaison's Report. The full report can be viewed at PalmBeachTPA.org/TAC.

2. ACTION ITEMS

There are no action items on the agenda.

3. INFORMATION ITEMS

3.A. Vision 2050 Long Range Transportation

ANDREW UHLIR, Deputy Director of Programs and Stewart Robertson, Kimley-Horn and Associates, Inc. representative, provided a presentation.

There were no public comments.

NARESH MARCHAVARAPU asked to set up a meeting with TPA staff and questioned which projects are cost feasible.

KAMETRA DRIVER asked if the City of Belle Glade submitted any projects.

CHAIR CROWLEY asked how the projects are categorized in the Cost Feasible, Illustrative, and Local Desires buckets, and how are conflicts and inconsistencies being addressed between agencies.

- 4. ADMINISTRATIVE ITEMS
- 4.A Governing Board Summary Points September 19, 2024
- 4.B FDOT Scheduling Report September 2024
- 4.C Next Meeting December 4, 2024

There were no public comments on these items.

4.D Adjournment

There being no further business, the meeting was adjourned at 10:09 a.m.

This signature is to attest that the undersigned is the Chair, or a designated nominee, of the Technical Advisory Committee and that information provided herein is the true and correct Minutes for the October 2, 2024 meeting of the Technical Advisory Committee, dated this 4th day of December 2024.

Natalie Crowley

TAC Chair

EXHIBIT A

TAC Member Attendance Record

		1	1	enuance			1					
REPRESENTATIVE/Alternate Agency Name	Nov `23	Dec '23	Jan `24	Feb `24	Mar `24	Apr `24	May '24	Jun `24	July `24	Aug `24	Sep `24	Oct '24
CHAIR NATALIE CROWLEY/ Giles Rhoads City of Palm Beach Gardens - Planning		Р		Р	Р	Р	Р	Р	ALT		Р	Р
VICE CHAIR DENISE MALONE City of Greenacres - Planning & Engineering		Р		Р	Р	Р	Р	E	Р		E	Р
MOTASEM AL-TURK/Gary Dunmyer PBC Engineering		Р		ALT	ALT	Е	ALT	Р	ALT		ALT	ALT
JAMES BELL/Tamashbeen Rahman City of Boca Raton - Planning		Р		Р	Р	Р	Р	Р	Р		Р	Р
NARESH MACHAVARAPU/Pia Hansson-Nunoo City of Boca Raton - Engineering		Р		Р	Р	Р	ALT	Р	ALT		Р	Α
VACANT/ANDREW MACK City of Boynton Beach - Public Works & Eng.		ALT		А	Р	А	А	-	Р		Р	ALT
JASON M. KAUFMAN/Begona Krane City of Delray Beach		Р		Р	Р	Р	Р	Р	Р		Р	Р
JAMIE BROWN/Troy Perry City of Lake Worth Beach - Public Services		А		-	Р	ALT	Р	Р	Р		Р	Р
TERRENCE BAILEY/Roberto Travieso City of Riviera Beach – Community Dev.	Scheduled Break	Р	Scheduled Break	Р	Р	Р	Р	Р	Р	Scheduled Break	Р	Р
JOHNPAUL O'CONNOR/Greg Langowski City of Westlake		Р	Schedul	Р	Р	Р	Р	Р	А		Р	E
ALEX HANSEN /Ana Maria Aponte City of West Palm Beach - Planning	No Meeting Held –	Р	No Meeting Held –	Р	Р	Р	Р	Р	Р	No Meeting Held –	Р	ALT
JESSICA KELLER /Kevin Volbrecht City of West Palm Beach - Engineering	Meetin	Р	Meetin	Р	А	Р	А	A	А	Meetin	-	-
KENNY WILSON/Janelle St. Ange PBC Health Department - Environ/Air Pollution	. <u>8</u>	P	. <u>8</u>	P	Р	Р	Р	Р	E	No	P	Р
Michael Giambrone/Andrew Gamboa-Villamil PBC Airports Department - Planning		Р		ALT	ALT	Р	E	Р	Р		ALT	Р
BRYAN DAVIS/Kevin Fischer PBC Planning, Zoning & Building		ALT		ALT	Р	Р	Р	Р	Р		Р	Р
YASH NAGAL/Ira Dangleben Palm Tran		Р		Р	Alt	ALT	Р	ALT	ALT		ALT	ALT
AARON HOFFMAN/Carl Baker Port of Palm Beach		Α		Р	Р	Р	E	Р	Р		Р	Р
JOYCE CAI /Latoya Bunches School District of Palm Beach County		Р		Р	Р	ALT	Р	Р	Р		Р	Р
LORAINE CARGILL/Vicki Gatanis South Florida Regional Transportation Authority		ALT		ALT	ALT	ALT	А	ALT	E		Р	Р
THOMAS HERNANDEZ/Chang-Jen Lan Town of Jupiter- Engineering		ALT		Р	Р	ALT	Р	ALT	ALT		Р	Р

VACANT/Anders Viane Town of Lake Park	Р	A	Α	ALT	ALT	ALT	ALT	ALT	А
KIM DELANEY/Thomas Lanahan Treasure Coast Regional Planning Council	Р	Р	Р	Р	Р	Р	Р	ALT	Р
FELIPE LOFASO/ Kim Glas-Castro Village of Palm Springs	Р	Р	Р	Р	Р	Р	Р	Р	Р
CHRISTOPHER MARSH/Bradford O'Brien Village of Royal Palm Beach	Р	Р	Α	Р	Р	А	Р	Р	Р
JONATHAN REINSVOLD/Tim Stillings Village of Wellington	Р	Р	Р	А	Р	А	Р	Р	Р
KAMETRA DRIVER/ Vacant City of Belle Glade	-	-	-	-	-	-	-	-	Р

P = Member Present

Alt = Alternate Present *New Appointment E = Excused Absence - = Member not assigned A = Unexcused Absence

EXHIBIT A

(Continued)

OTHERS PRESENTING REPRESENTING

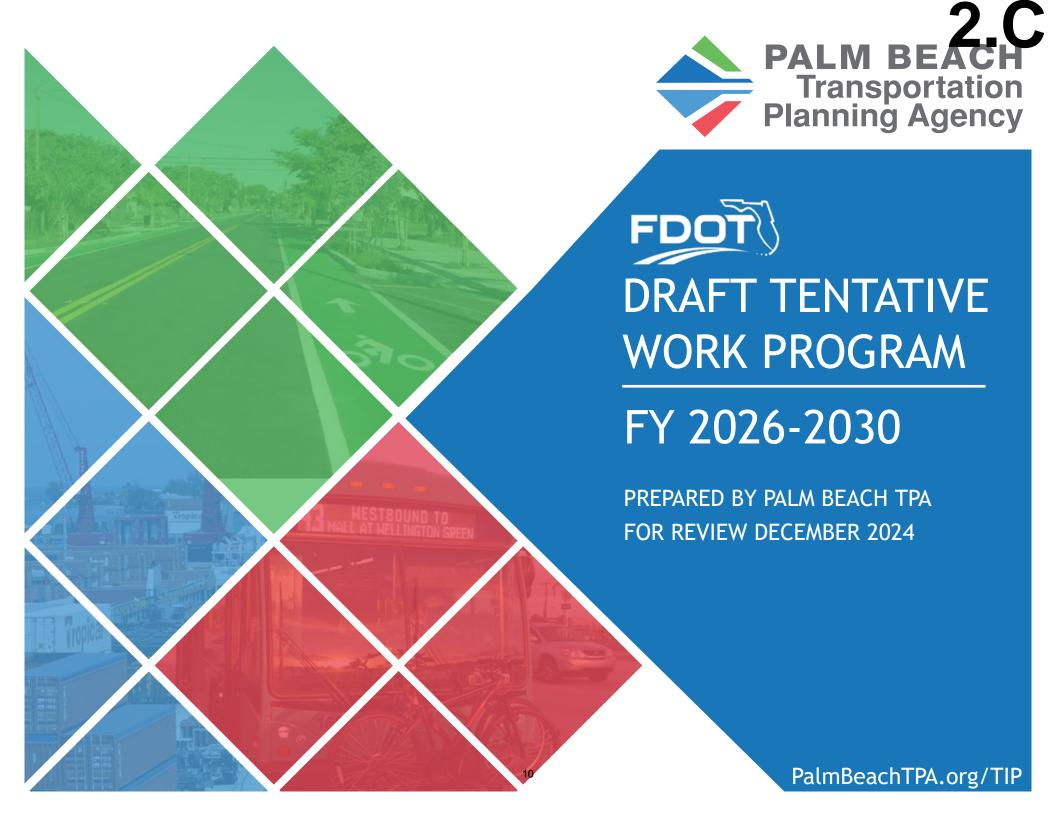
Marsha Taylor- Long FDOT Tony Norat FDOT Rogelio Perez SFRTA

Khurshid Mohyuddin Palm Beach County

Stewart Robertson Kimley-Horn & Associates

Andrew Uhlir Palm Beach TPA
Brian Ruscher Palm Beach TPA
Melissa Eble Palm Beach TPA
Ruth Del Pino Palm Beach TPA

Shiloh Toler City of Boynton Beach



Executive Summary

One of the primary roles of the Palm Beach TPA is the adoption of the Transportation Improvement Program (TIP) [23 C.F.R. § 450.324], a five-year program allocating anticipated revenues to transportation improvements to all modes of travel in Palm Beach County. The TIP identifies transportation improvements funded by Federal, State and local sources. In Florida, the TIP is based on and reflects the Florida Department of Transportation's (FDOT) Work Program for Palm Beach County for the same time period.

The TPA must adopt an updated TIP annually [§ 339.175(8), Fla. Stat.]. The TIP for Fiscal Years 2025-2029 was adopted on June 20, 2024 and the TIP for FY 2026-2030 will be considered for adoption on June 12, 2025. Prior to adoption, FDOT works to develop a Draft Tentative Work Program for FY 2026-2030 that continues to advance projects in the previously adopted TIP and allocates funding, to the maximum extent feasible, the Palm Beach TPA's List of Priority Projects (LOPP) that were adopted July 18, 2024. The graphic below illustrates the TIP development process.

Transportation Improvement Program (TIP) Development Process

Draft Tentative Project List of **Transportation Improvement Priority Projects (LOPP)** Work Program (DTWP) Program (TIP) Development The TPA adopts a List of Priority FDOT provides a draft of the Work FDOT provides a final version of the Regionally significant projects are selected from the Long Range Projects for the following programs: Program for TPA review. Work Program to the TPA to build Transportation Plan (LRTP). Smaller the TIP. The TPA adopts the TIP and projects are submitted by the TPA. · State Road Modifications (SRM) The TPA reviews the status of TPA transmits it to FDOT, FHWA and FTA. FDOT, and local jurisdictions Local Initiatives (LI) Priority Projects, FDOT Strategic through the TPA's application Intermodal System projects, and Transportation Alternatives (TA) other projects of significance. process. The TPA submits the LOPP to FDOT for review and inclusion into the Projects are evaluated to determine feasibility. Work Program.

Role of the TPA in Reviewing the Draft Tentative Work Program

Florida requires that that each FDOT district office shall make a presentation at a meeting of each metropolitan planning organization in the district [§339.135(4)(d), Fla. Stat. (2014)] to:

- 1. Hear requests for new projects to be added to the district work program.
 - The tables summarizing the status of TPA priority projects facilitate this discussion.
- 2. Hear requests for existing projects to be deleted from the district work program.
 - The table summarizing new FDOT Projects and the full FDOT Draft Work Program and committee presentations facilitate this discussion.
- 3. Determine the necessity of making any changes to projects included or to be included in the district work program.
 - § 339.135(3)(c)(3), Fla. Stat. (2014) further stipulates that the district shall provide written justification for any project proposed to be rescheduled or deleted from the district work program which project is part of the metropolitan planning organization's transportation improvement program and is contained in the last 4 years of the previous adopted work program.

To facilitate the review of the draft tentative work program according to these purposes, the TPA has created the following summary tables:

- 1. TPA Major Projects
- 2. Local Initiatives Projects
- 3. Transportation Alternatives Projects
- 4. Shared Used Network (SUN) Trail Projects
- 5. Active & Under Construction Projects (previously programmed in the work program and are currently active)

Table 1: Major Projects

Projects are predominantly on state roadways using state funding sources, including but not limited to District Dedicated Revenue (DDR) and Primary Highways & Public Transportation Funds (DS).

Projected funding availability is anticipated to be approximately \$20.4 Million/year but varies yearly. FDOT requests the TPA "oversubscribe" to ensure programming of all available funds.

Shown in \$1,000s

Year -	Applicant/									D	TWP FY 2	026-2030					Addt'l Funds	Shown in \$1,000s
Rank	Lead Agency	Location	Description	Proj. No.	Total Cost	< FY 26		FY 26	F	Y 27		7 28		FY 29	F	Y 30	Needed	Notes
	Palm Beach			4393255			PL	\$2,571	PL	\$2,571	PL	\$2,571	PL	\$2,571	PL	\$2,571		
	TPA	TPA Planning & Administration as detailed in the U	PWP	4393256 4393257	\$23,413	N/A	SU	\$2,006	SU	\$2,100	SU	\$2,150	SU	\$2,150		\$2,150		
				2296643	\$4,682	\$4,682		, ,		. ,		. , ,				1,7.55		
04-1	FDOT	SR-7 from 60th St to Northlake Blvd	Construct new 4L road	2296645	\$257								PE	\$257				Pending litigation
011	1501	SK 7 Holl Godf St to Northlake Biva	Construct New 12 Your	2296646	\$100,003	\$8,393	PE	\$3,000			RRU	\$24	ENV CST	\$473 \$81,003		\$2,369 \$4,740		r chaing intigation
04-2	FDOT	SR-7 from Okeechobee Blyd to 60th St	Widen from 2L to 4L	2296644	\$114	\$114												Pending litigation
04-2	1001	SK-7 HOITI OKEECHODEE DIVI to dotti St	Widen from 2E to 4E	2296647	\$48,762	\$477	PE	\$750	RRU	\$3	CST	\$47,532						rending ilugation
14-1	FDOT/ SFRTA	Passenger Rail Service on FEC Tri Rail: West Palm Beach to Jupiter	Transit Alternative Analysis to extend commuter rail service onto the FEC corridor from Broward County Line or via the Northwood Crossover; Construct Stations and Rolling Stock and construct 5 new stations 45th St, 13th St, Park Ave, PGA Blvd, and Toney Penna Dr	4170317	\$131,350	\$1,350											\$130,000	FEC easement/ access fee and 0&M needed for PD&E. Project funds require additional coordination with FDOT
14-3	FDOT	Atlantic Ave from SR-7 to E of Lyons Rd	Widen from 2L to 4L, including buffered 7' bike lanes and 6' sidewalks	2296584	\$39,901	\$35,554	ROW	\$1,080	ROW	\$142			ROW	\$124	ROW	\$3,000		
16-1b	FDOT	Atlantic Ave from Florida's Turnpike to Cumberland Dr	Widen from 4L to 6L, including 7' buffered bike lanes and 10' shared-use-paths where feasible	4405754	\$59,923	\$3,489	ROW	\$7,240	ROW	\$2,000	ROW	\$5,198	CST	\$39,989	CST	\$2,007		
16-1c	FDOT	Atlantic Ave from Cumberland Dr to Jog Rd	Widen from 4L to 6L, including 7' buffered bike lanes and 10' shared-use-paths where feasible	4405755	\$47,247	\$2,817	ROW	\$8,503	ROW	\$2,500	ROW RRU	\$4,140 \$50	CST	\$27,230	CST	\$2,007		
17-1	FDOT/ Palm Tran	US-1: Camino Real Rd to Indiantown Rd			561 Plan Tra	ansit Corridor:	New en	hanced transit se	ervice wit	th associated	multimoda	l facilities						
17-1b	Palm Tran/ FDOT	US-1: Palmetto Park Rd to Northlake Blvd	Construct 14 enhanced transit shelters within existing ROW	4383864	\$6,046		CST	\$5,998	CST	\$48								
17-1c	Boca Raton/ FDOT	US-1: Camino Real to NE 8th St/Mizner Blvd in Boca Raton	Lane Repurposing from 6L to 4L between Camino Real and SE Mizner Blvd; associated multimodal facilities	4383865	\$9,390	\$939	CST	\$8,451										
17-1d	WPB/ FDOT	US-1: 25th St to 45th St in West Palm Beach	Reconstruct roadway to include pedestrian and bicycle facilities and safety enhancements	4383866	\$14,235	\$578									CST	\$13,657		FDOT approved revised concept.
17-1f	FDOT/ N Palm Beach	US 1: Northlake Blvd to Parker Bridge in North Palm Beach	Lane Repurposing from 6L to 4L with shared-use paths, bicycle lanes, landscaping and furnishing zone	4383867	\$8,672								PE	\$920			\$7,752	Lane repurposing application approved by FDOT.
17-1g	Lake Worth Beach/ FDOT	US-1: Dixie/Federal Junction to Gregory Rd in Lake Worth Beach	Lane Repurposing from 4L to 3L; associated multimodal facilities	TBD	\$5,674												\$5,674	City is working on FDOT lane repurposing application

Table 1: Major Projects

Shown in \$1,000s

V	Applicant/								TWP FY 2026-2030			Addt'l Funds	Shown in \$1,000s
Year - Rank	Lead Agency	Location	Description	Proj. No.	Total Cost	< FY 26	FY 26	FY 27	FY 28	FY 29	FY 30	Needed	Notes
18-1	TPA & Palm Tran /FDOT	Okeechobee Blvd from SR-7 to US-1; SR-7 from Forest Hill Blvd to Okeechobee Blvd			561 Plan Tra		New enhanced transit so	I ervice with associated	I multimodal facilities				
18-1b	Palm Tran/ FDOT	Okeechobee Blvd from SR-7 to US-1; SR-7 from Forest Hill Blvd to Okeechobee Blvd	Construct enhanced transit shelters within existing ROW	4417584	\$5,900	\$900				CAP \$5,000			TPA working with Palm Tran to refine shelter design and locations
18-1c	TPA/ FDOT	Okeechobee Blvd from SR-7 to US-1; SR-7 from Forest Hill Blvd to Okeechobee Blvd	FDOT feasibility study based on TPA planning study recommendations	4513801	\$2,000	\$550	PLN \$1,450						
40.0	TPA/			4417561	\$16,170	\$16,170							Under Construction.
18-2	FDOT/FPL	SR-80 from SR-15 to CR-880	Add street lighting and guardrails	4535581	\$4,181	\$621		RRU \$15 CST \$3,545					In phases.
18-3	TPA/ FDOT	US-27 Connector from US-27 to SR-715	Construct new 2-lane road	4417571	\$134,705	\$250					PDE \$1,500	\$68,455	Request of \$3.955M for PDE. Alternative Corridor Evaluation (ACE) underway. Estimated cost of PE, ROW, CST is \$64.5 M
19-1	TPA & Palm Tran /FDOT	Lake Worth Rd from SR-7 to US-1; SR-7 from Lake Worth Rd to Forest Hill Blvd	561 Plan Transit Corridor: New enhanced transit service with associated multimodal facilities										
19-1a	Palm Tran	Lake Worth Rd from SR-7 to US-1; SR-7 from Lake Worth Rd to Forest Hill Blvd	Implement Transit Signal Prioritization	4463361	\$1,000	\$1,000							Advanced to current FY 2025
20-1	Boca Raton/ FDOT	Federal Hwy at Spanish River Blvd	Convert EB to SB right turn only to right/through with bike lane and mast arm conversion	4482641	\$3,014		PE \$279	PE \$21			CST \$2,714	ļ	
		Atlantic Ave at Military Trl; Belvedere at Military Trl; Forest Hill Blvd at I-95		4479441			PE \$566				CST \$3,856	j	
20-2 &	Palm Beach	US-1 at Silver Beach Rd, Military at Investment Ln, Okeechobee at Quadrille Blvd, Lakeview Ave at Quadrille Blvd	Replace span wire traffic signals with mast arms and steel strain pole span wires and upgrade supporting infrastructure. Upgrade	4480731			PE \$422	PE \$21				\$11,200	ROW and CNST remain unfunded
20-4	County/ FDOT	US-1 at SE 1st St, 7th Ave N, 10th Ave N, 13th Ave N; Boynton Beach Blvd at US-1, Congress Ave, Seacrest Blvd, Miltary Trl, Hagen Ranch Rd; Congress Ave at Dolan Rd; Atlantic Ave at Hamlet Dr; Lake Ave at SR-A1A (include w/ FM 4476631)	to mast arm signals; enhanced pedestrian signals and detection; upgrade ITS elements and roadway lighting; curb ramp and sidewalk upgrades to meet ADA.	4481071	\$40,202		PE \$637					\$23,500	ROW and CNST remain unfunded
20-3	Boca Raton/ FDOT	Glades Rd/SR-808 at Town Center Blvd; I-95 NB off ramp at W Palmetto Park Rd; I-95 SB off ramp at Palmetto Park Rd; US-1 at Royal Palm Way; US-1 at Hidden Valley Blvd	Replace span wire traffic signals with mast arms and upgrade supporting infrastructure	4480641	\$12,605		PE \$719				CST \$6,657	,	
		US-1 at Glades Rd, NE 15th Ter, and NE 24th Ter		4481351			PE \$550		ROW \$547	ROW \$259			
L											CST \$3,487		

Table 1: Major Projects

Shown in \$1,000s

Year -	Applicant/ Lead	Location	Description	Proj. No.	Total Cost					D	TWP FY 2026-2030			Addt'l Funds	Notes
Rank	Agency	Escación	Description	Fioj. No.	Total Cost	< FY 26	FY	26	FY	ſ 27	FY 28	FY 29	FY 30	Needed	Notes
20-5	Palm Beach County/ FDOT	SR-715 from Hatcher Rd to Paul Rardin Park SR-715 from Airport Rd to SW 14th St	Construct 6' sidewalk on W side of roadway.	4479451	\$2,263		PE	\$467				CST \$1,796	;		
21-1	TPA/ FDOT	Forest Hill Blvd from W of Jog Rd to Military Trl	Add roadway lighting on N side and pedestrian lighting, bus bay layover facility, enhanced crosswalks at three signalized intersections, green markings in bicvcle conflict zones	4498771	\$2,616		PE	\$670	ENV	\$30				\$1,916	
21-2	TPA/ FDOT	Congress Ave from Lake Worth Rd to Forest Hill Blvd	Add pedestrian lighting, enhanced crosswalks at six signalized intersections, and bus stop amenities	4498791	\$2,966		PE	\$434	ENV	\$30				\$2,502	
	Boca Raton/	SR-A1A at Spanish River Blvd and Camino Real (include w/ FM 4476611); US-1 at Jeffery St, NE 32nd St, NE 20th St, Fire Station #1, NE Mizner Blvd, SE Mizner Blvd, and Camino Real;	Replace span wire traffic signals with mast	4495531					PE ENV	\$495 \$30				\$5,090	
21-3	FDOT	Yamato Rd at NW 2nd Ave (include w/ FM 447657.1); Glades Rd at NW 2nd Ave and Pinehurst Ln; I-95 NB Ramp at Peninsula Corp Dr; I-95 SB Ramp at Peninsula Corp Dr	arms and steel strain pole span wires and upgrade supporting infrastructure	4498751	\$9,347				PE ENV	\$325 \$30			CST \$3,377		
21-4	TPA/ FDOT	SR-7 from Glades Rd to Bridgebrook Dr	Modify resurfacing project to add sidewalk on E side and green markings in bicycle conflict zones	4476701	\$12,629	\$12,601	CST	\$28							FDOT able to incorporate sidewalk on E side
21-6	FDOT	Indiantown Rd at Central Blvd	Conduct PD&E to evaluate congestion mitigation alternatives with minimal adverse impacts to pedestrians, bicycles, and local businesses	4499351	\$3,310		PDE	\$3,310							Accelerated from FY 28 to FY 26
23-1	TPA/ FDOT	US-1 from Universe Blvd to Indiantown Road	Widen existing sidewalks to shared use paths	TBD	\$10,700									\$10,700	Potential SUN Trail eligiblity requiring coordination from Ocean Dr to Ocean Way. Possible Resurfacing project alignment.
23-2	PBC/ FDOT	Palm Beach County Traffic Signals at a various locations	Flashing Yellow Arrows	4535891	\$2,103									\$2,103	Program ready but additional coordination needed.
23-3	PBC/ FDOT	Palm Beach County Traffic Signals at a various locations	Signal Upgrades	4535901	\$4,109 \$769,489	¢00 487		¢40 131		¢13 907	¢62.213	¢161 772	¢54 470	\$4,109	Program ready but additional coordination needed.

Cost Summary \$769,489 \$90,487 \$49,131 \$13,907 \$62,213 \$161,772 \$54,479 \$273,000

Table 2: Local Initiatives Program

This program is for projects on non-state roadways that are federal-aid eligible. Funding typically comes from the \$22.8 Million/year federal Surface Transportation Block Grant (STBG) program, known locally as SU funds, allocated to the TPA for prioritization. STGB funds allocated to FDOT, known as SA, sometimes supplement the projects.

						DTWP FY 2026-2030									1	Shown in \$1,000s	
Year -	Applicant/ Lead Agency	Location	Description	Proj. No.	Total Cost											Addt'l Funds Needed	Notes
Rank	Lead Agency					<fy 26<="" th=""><th>F</th><th>Y 26</th><th>F</th><th>Y 27</th><th>FY 28</th><th>FY</th><th>29</th><th>F۱</th><th>7 30</th><th>needed</th><th></th></fy>	F	Y 26	F	Y 27	FY 28	FY	29	F۱	7 30	needed	
17-1 & 17-5	West Palm Beach/ FDOT	36th St & bridge from Australian Ave to Poinsettia Ave in West Palm Beach	Construct buffered bike lanes, pedestrian enhancements and bridge	4415701	\$18,244	\$2,008	CST	\$16,237									
19-2	Palm Beach County	Cresthaven Blvd from S Jog Rd to S Military Trl	Construct 7' buffered bike lanes and three intersection modifications	4460861	\$4,603	\$3,155	CST	\$1,447									
19-4	West Palm Beach	25th St from Australian Ave to Broadway Ave	Lane Repurposing from 4 lanes to 3, construct R/R gate enhancements, ADA upgrades, buffered bike lane/ designated bike lane, lighting improvments, sidewalks	4460901	\$7,036	\$3	CST	\$7,033									
19-6	Wellington	Greenview Shores Blvd- from Binks Forest Dr to Wellington Tr	Widen the northern pathway from 8' to 10'. Upgrade intersections and pedestrian- crossings with enhanced visibility and signage.	4460821	\$1,258	\$1,258											Project to be deleted and funds reallocated to 448299-1
20-2 21-1 22-2	SFRTA	SFRTA - Tri-Rail Service	Purchase passenger rail cars	4481031	\$15,000	\$4,313	CAP	\$6,087	CAP	\$4,600							
20-3	Lake Worth Beach	South East Coast Street and S. H Street	Reconstruct roadways to one-way pair with 4' designated bike lanes	4483541	\$7,889	\$5			CST	\$7,884							
20-4	Wellington	Greenbriar Blvd from Aero Club Drive to Greenview Shored Blvd.	Construct 10' shared-use path on north side of roadway. Upgrade intersections and pedestrian crossings with enhanced visibility and signage.	4482991	\$6,279	\$3,679	CST	\$2,600									
20-5	Wellington	C-2 Canal from Greenview Shores Blvd to Bent Creek Rd	Construct 10' shared use pathway	44 83061	\$616	\$5	CST	\$549									Project to be deleted and funds reallocated to 448299-1
20-6	Royal Palm Beach	Various Locations - Residential Roads	Construct ADA Improvements - Sidewalks and Curb Ramps	4483051	\$671	<u>\$5</u>	CST	\$666									
21-2	Palm Beach County	Prosperity Farms from 800' N of Northlake Blvd to Donald Ross Rd	Construct 4' designated bike lanes	4498471	\$7,700	\$5	CST	\$2,447	CST	\$3,528							
22-3	Palm Beach Gardens	Gardens Parkway from Alternate A1A to Prosperity Farms Road	5' designated bike lane and 8' sidewalk	4508001	\$4,634	\$5			CST	\$4,620							
22-4	Palm Tran	Palm Tran electric buses and Palm Tran Maintenance Facility (Electronics Way) charging stations	Purchase 4 electric buses and install electric charging at maintenance facility	4507981	\$5,000							CAP	\$5,000				
22-5	Delray Beach	Barwick Rd from Lake Ida Rd to Sabal Lakes Rd (N)	10' shared use path and new sidewalk	4507931	\$2,531	\$5			CST	\$2,091							
22-6	Palm Tran	Countywide	Bus Stop Improvements	4507971	\$5,000							CAP	\$5,000				
22-7	ITID	Temple Blvd, Hall Blvd, 140th Ave	Seminole Speed Tables	4507951	\$627	\$5			CST	\$526							
23-1	ITID	140th Ave N, Temple Blvd, and Hall Blvd	Construct 10' shared use pathways and 8' pathways.	4507951	\$5,369											\$4,109	Waiting federal aid eligiblity
23-3	Boca Raton	Boca Raton Traffic Signals	Traffic Signal Updates and ITS Improvements Phase 1	4535181	\$2,039							PE	\$5	CST	\$2,034		
23-4	West Palm Beach	7th Street from Australian Ave to Tamarind Blvd	Construct buffered bike lanes and widen sidewalks	4535201	\$1,851							PE	\$5	CST	\$1,846		FDOT vetting railroad portion
23-5	SFRTA	SFRTA - Tri-Rail Service	Rolling Stock - New Train	4535271	\$5,000	\$5,000											Project advanced to FY 25

Table 2: Local Initiatives Program

Shown in \$1,000s

Year -	Applicant/	Location	Description	Proj. No.	Total Cost			C	TWP FY 2026-	2030		Addt'l Funds	Notes
Rank	Lead Agency				70000	<fy 26="" 26<="" fy="" th=""><th>FY 27</th><th>FY 28</th><th>FY 29</th><th>FY 30</th><th>Needed</th><th></th></fy>		FY 27	FY 28	FY 29	FY 30	Needed	
23-6	Palm Beach County	Palm Beach County Traffic Signals	Signal Upgrades	4535261	\$5,293					PE \$5	CST \$5,288		Additional coordination needed
23-7	Wellington	Wellington Trace from east of Draft Horse Ln to Greenview Shores Blvd	Widen sidewalks and construct roundabout at Primrose Lane	4535911	\$2,988							\$1,795	Requires more coordination on scope
23-8	Palm Beach County	Palm Beach County Traffic Signals	Flashing Yellow Left & Right Turn Arrow Upgrades	4535171	\$4,693							\$3,062	Additional coordination needed
			Cos	st Summary	\$112,447	\$18,188	\$36,516	\$23,249		\$10,015	\$9,168	\$8,965	

Table 3: Transportation Alternatives Program

This program is for non-motorized projects on or off the federal-aid eligible network. Sources of funding are from the approximately \$5.1 Million/year of the federal STBG Transportation Alternatives (TA) set-aside program, known locally as TA, that is allocated to the TPA for prioritization.

										_						Shown in \$1,000s
Year - Rank	Applicant/ Lead Agency		B	Proj. No.	Total Cost			v 26			TWP FY 20:			FV 20	Addt'l Funds Needed	Notes
Kalik	Leau Agency	Location	Description			< FY 26	r	Y 26	FY	27	FY28		FY 29	FY 30	Needed	
21-3	ITID	Grapeview Blvd from Key Lime Blvd to 60th St and Key Lime Blvd from Hall to M-1 Canal	Construct 10' shared use path and 8' pathway	4490021	\$3,321	\$1,663	CST	\$1,658								
22-1	ITID	Hamlin Blvd from Hall Blvd to Grapeview Blvd; Grapeview Blvd from Hamlin Blvd to Citrus Grove Blvd; Citrus Grove Blvd from Hall Blvd to Avocado Blvd	Construct 10' shared use path and expand existing sidewalk to 8'	4507871	\$1,305	\$5	CST	\$1,300								Delayed to FY 26. Waiting federal aid eligiblity.
22-2	Palm Beach Gardens	Fairchild Ave from Fairchild Gardens Ave to Campus Dr	Construct buffered bicycle lanes and 8' pathway on south side of roadway	4508291	\$1,413	\$5	CST	\$1,408								
22-3	West Palm Beach	49th St from Greenwood Ave to North Flagler Drive	Construct ADA curb ramps and sidewalks, traffic calming speed humps and sharrows	4508621	\$570	\$5	CST	\$565								
22-4	Royal Palm Beach	Various Locations - Local Roads	Install pedestrian and bicycle network wayfinding signage	4508241	\$879	\$5	CST	\$874								
22.5	Boca Raton	SW 18th Street from Military Trl to Addison Ave	Construct 10' shared use paths and missing crosswalks and sidewalks	4507841	\$415	\$5	CST	\$410								
22-5	SFRTA	SW 18th Street from Military Trl to Addison Ave	Construct 10' shared use paths and missing crosswalks and sidewalks	4507842	\$1,155	\$	CAP	\$1,155								
23-1	Boca Raton	NW 6th Way from South of NW 38th Drive/Circle to Spanish River Blvd	Construct 10' shared use path and include bicycle and pedestrian intersection upgrades.	4529981	\$1,401	\$5			CST	\$969					\$427	
23-2	Palm Beach County	Camino Real from Spanish River Rd to South Ocean Blvd	Construct 7' buffered bike lanes on both sides of the road and 5 ft sidewalk on the south side	4530021	\$1,367	\$5			CST	\$1,362						
23-3	West Palm Beach	Spruce Ave from 36th St to 40th St	Construct designated bike lanes, ADA curb ramps and sidewalks, new crosswalks, traffic calming, and pedestrian scale lighting.	4529991	\$1,583	\$5			CST	\$1,578						
23-4	Palm Beach Gardens	Lilac St from North Military Trl to Plant Dr	Widen existing sidewalk to 10' shared use path and construct new 10' shared use path with a midblock crossing.	4530011	\$1,149	\$5			CST	\$1,144						
23-5	ITID	140th Ave North from Orange St to 61st St North and 61st St North from 140th Ave North to the M-1 Canal	Construct 8' unpaved path	4530001	\$1,004	\$	PE	\$5	CST	\$999						
<u>24-1</u>	West Palm Beach	Palm St from Lake Ave to US-1/Dixie Hwy	Construct bike lanes and ADA improvements for pedestrian facilities	4548781	\$2,012	\$	PE	\$5			CST :	\$1,969				
<u>24-2</u>	Boca Raton	NW 2nd Ave from Jeffrey St to Hidden Valley Blvd	Construct two-way bicycle path on east side of the road with bicycle intersection improvements	4548771	\$2,646	\$	PE	\$5			CST :	\$1,827				
<u>24-3</u>	Palm Beach County/Boca Raton	Camino Real from Dixie Hwy to Federal Hwy	Construct a raised bicycle lane on both sides of the road	4549511	\$1,046	\$	PE	\$5			CST :	\$1,041				
24-4	Palm Tran	Palm Beach Lakes Blvd from Executive Center Dr to	Transit Access Improvements	new	\$789	\$									\$789	Moved from LI
		Australian Ave		t Summary		\$1.708		\$7.391		\$6.052		4.837		I .	\$1,216	

Cost Summary \$22,057 \$1,708 \$7,391 \$6,052 \$4,837 \$1,216

Table 4: SUN Trail Priorities

Projects must be located on the SUN Trail Network. SUN Trail projects are through a competitive state application process that must by FDOT in addition to inclusion on the TPA's List of Priority Projects (LOPP).

Shown in \$1,000s

Year	Applicant/	Location	Description	Proj. No.	Total Cost				TIP FY 2025-202	9		Addt'l Funds	Notes
	Lead Agency	2000.011	2 cop.ac		Total cost	<fy 25<="" th=""><th>FY25</th><th>FY 26</th><th>FY 27</th><th>FY 28</th><th>FY 29</th><th>Needed</th><th>Notes</th></fy>	FY25	FY 26	FY 27	FY 28	FY 29	Needed	Notes
2023	Jupiter		All project phases to close gap in SUN Trail and East Coast Greenway Network		\$7,147							\$7,147	
2023	Boca Raton	A1A from Camino Real to Beach Club Way	Feasibility Study and Design for SUN Trail Connection across the Camino Real Inlet Bridge	TBD	\$3,000							\$3,000	

Cost Summary \$17,294

Table 5: Active and Under Construction TPA Priorities

The table below summarizes projects that are close to construction or are currently under construction. The list includes previously funded TPA Priorities that do not not appear in the 5-Year TIP. However, the list may include some projects that still have funding in the TIP. Projects are noted until the project reaches completion.

Shown in \$1,000s

					10W11 111 \$1,0003	
Year - Rank	Applicant/ Lead Agency	Location	Description	Proj. No.	Total Cost	Status
Major Pr	ojects					
16-1a	FDOT	Atlantic Ave from east of Lyons Rd to Florida's Turnpike	Widen from 4L to 6L, including 7' buffered bike lanes and 10' shared-use-paths where feasible	4405752	\$8,265	Under construction.
17-1a	Palm Tran	US-1: Palmetto Park Rd to Northlake Blvd	Implement Transit Signal Prioritization for entire corridor	4383863	\$2,000	Palm Tran working towards implementation in 2025.
17-2	Boynton Beach/ FDOT	Boynton Beach Blvd from I-95 to US-1	Reconstruct to narrow vehicle lanes, construct 9' sidewalk on N, 15' shared use path on S, pedestrian lighting	4440791	\$10,177	Under Construction. Estimated Completion: Fall 2025.
18-1a	Palm Tran	Okeechobee Blvd from SR-7 to US-1; SR-7 from Forest Hill Blvd to Okeechobee Blvd	Implement Transit Signal Prioritization for entire corridor	4417582	\$1,000	Funding to be flexed in 2025.
18-2	TPA/ FDOT/FPL	SR-80 from SR-15 to CR-880	Add street lighting and guardrails	4417561 4417562 4535581	\$27,926	Under Construction. Project is in phases. Guardrail programmed in FY 27.
20-6	TPA/ FDOT	SR-715 from SR-80 to W of Canal St South	Modify resurfacing project to add buffered bicycle lanes, missing sidewalk connections to SR-80 and to PB State College entrance, and roadway lighting.	4398451	\$5,661	Under Construction. Estimated Completion Aug 2025.
20-8	Lake Worth Beach/ FDOT	Lake Ave/Lucerne Ave/SR-802 from E of A St to E of Golfview Rd	Modify resurfacing project to add stamped concrete crosswalks, replacement of sidewalk pavers, and improved stormwater drainage.	4461041	\$5,207	Under Construction. Estimated Completion: Early 2025.
17-1e	TPA/ FDOT	US-1: 59th St to Northlake Blvd in Riviera Beach and Lake Park	Reconstruct as 4L, add bike lanes and medians; move barrier wall on bridge to protect bike lanes;-add street lights/ped-scale lights where feasible	4383862	\$14,622	In Design. Project Letting Feb 2025.
21-5	TPA/ FDOT	Boynton Beach Blvd from Congress Ave to E of I-95	Modify resurfacing project and interchange capacity project to provide wider sidewalks and buffered bike lanes on both sides of roadway	4358041 4476671	\$94,874	In Design. Notice to Proceed June 2025.
Local Ir	nitiatives					
14-5	Lake Park/ FDOT	FEC Railroad Crossings Countywide	Install Safety/Quiet Zone infrastructure on FEC corridor	4353432	\$3,506	Under Construction. Estimated Completion: Feb 2025.
14-6	SFRTA	Tri Rail Northern Layover Facility: CSX tracks E of I-95 in Mangonia Park/WPB	Construct new facility to enhance O&M for existing system and support Jupiter extension	4297671 2368542	\$45,733	Includes modifications for train wash; 90% Design plans expected in early 2025
15-2	West Palm Beach	West Palm Beach: 25th St to Tri-Rail Station to SR 80	Purchase seven (7) vehicles to support new N/S trolley service	4383901	\$1,505	Evaluating vehicles for procurement.
15-3	Palm Tran	Various locations along existing Palm Tran bus routes	Construct 30 transit shelters	4383921	\$600	5 Year implentation plan under development.
15-4	West Palm Beach	Various locations along existing WPB trolley lines	Construct seven (7) trolley shelters	4383961	\$571	Project will councide with implementation of vehicles (LI 15-2).
17-2	Delray Beach	Lindell Blvd from Linton Blvd to Federal Hwy/US 1	Construct sidewalks and separated bike lanes	4415331	\$12,143	Under Construction. Estimated Completion: June 2026
17-4	Palm Tran	Various Palm Tran bus stops	Replace 40 transit shelters	4415711	\$800	In procurement.
17-6	Delray Beach	Barwick Rd from Atlantic Ave to Lake Ida Rd	Construct sidewalks and separated bike lanes	4415321	\$10,446	Under Construction. Estimated Completion: June 2026

Table 5: Active and Under Construction TPA Priorities

Shown in \$1,000s

Year - Rank	Applicant/ Lead Agency	Location	Description	Proj. No.	Total Cost	Status
17-7	Delray Beach	Brant Bridge connector from Lindell Blvd to Brant Bridge	Construct sidewalks and separated bike lanes	4415861	\$2,540	LAP Commitment February 2025
18-1	Westgate CRA/ Palm Beach County	Westgate Ave from Wabasso Dr to Congress Ave	Lane repurposing from 5L to 3L to add designated bike lanes and widen sidewalks	4443711	\$4,832	Under Construction. Estimated Completion: Feb 2025.
18-6	Delray Beach	Germantown Rd from Old Germantown Rd to Congress Ave	Construct sidewalks and separated bike lanes	4443771	\$11,635	Construction in Summer 2024.
19-1	Palm Tran	Palm Tran electric buses and Palm Tran Maintenance Facility (Electonics Way) charging stations	Purchase 3 electric buses and install electric charging at maintenance facility	4460981	\$4,336	Orders expected in 2025, anticipated delivery 1 year after.
20-1	Palm Tran	Palm Tran electric buses and Palm Tran Maintenance Facility (Electronics Way) charging stations	Purchase 4 electric buses and install electric charging at maintenance facility	4482951	\$5,000	Orders expected in 2025, anticipated delivery 1 year after.
Transp	ortation Alternativ	ves .				
16-2	West Palm Beach/ FDOT	North Shore Bridge in West Palm Beach	Construct pedestrian bridge west of existing roadway bridge	4400151	\$1,812	Construction in Summer 2024.
16-3	West Palm Beach	Roosevelt Estates Neighborhood	Install ADA ramp improvements and crosswalks with texturized pavement	4400121	\$1,100	Under Construction. Estimated Completion December 2024.
17-1	West Palm Beach	Northmore neighborhood	Construct sidewalks and shared use pathways	4415271	\$1,325	Environmental updates necessary, procurement in June. Construction expected by 2025.
18-1	West Palm Beach	Trailway on NW side of Clear Lake connecting Okeechobee Blvd to Palm Beach Lakes Blvd	Construct 10' shared use path on west side of Clear Lake	4443501	\$1,998	Construction complete. Finalizing utility work.
19-1	Westgate CRA/ Palm Beach County	Seminole Blvd from Okeechobee Blvd to Oswego Ave	Construct 10-12' shared use paths, high visibility crosswalks, and pedestrian lighting	4460771	\$1,645	Under Construction. Estimated Completion: Jul 2024.
19-2	Boynton Beach	SE 1st St from Boynton Beach Blvd to Woolbright Rd	Construct 10' shared use path on western side of roadway	4460781	\$3,247	Construction Start July 2024
20-1	Lake Worth Beach	Various Locations - Local Roads	Construct ADA Curb Ramps and Sidewalk	4483011	\$1,095	Under Construction. Estimated Completion: 2025
20-2	Palm Beach Gardens	Kyoto Gardens Drive from Military Trail to Alt A1A $$	Construct 5' bike lane and 8' pathway on north side of roadway	4483021	\$1,314	Under Procurement. Construction in Fall 2024.
20-3	Westgate CRA/ Palm Beach County	Cherry Rd from Military Trl to Quail Dr	Construct 10-12' shared use path and pedestrian lighting on north side of roadway	4483031	\$1,894	Construction in early 2025.
20-4	Palm Tran	Countywide - 110 bus stops	Install 5' sidewalk connections and ADA bus stop enhancements	4483041	\$281	In procurement.



-





TDP Rule -14-73.001 of the Florida Administrative Code (F.A.C.) – Effective July 9th, 2024

SFRTA TDP Major Update due to FDOT: March 1st, 2025

Old TDP Rule Requirements

- Public Involvement
- > Relationship to Other Plans
- ➤ Situational Appraisal
- Mission and Goals
- ➤ Alternative Courses of Action
- ➤ Ten Year Implementation Program

New TDP Rule Requirements

- > Public Involvement
- > Relationship to Other Plans
- ➤ Metropolitan Planning Organization Coordination
- **▶** Demand Estimation
- Land Use Development Assessment
- ▶ Ten Year Operating and Capital Program

3

3



Goals and Objectives

Strategic Goals



Provide a safe system



Seek additional forms of revenue



Increase ridership and enhance the customer experience



Provide a productive, invested, and valued workplace



Enhance system operations



Effectively manage admirative services

Key Initiatives

Promote safety/reduce trespassing incidents and fatalities

Invest in customer experience and loyalty

Maintain and upgrade system infrastructure

Implement TOD initiatives

Foster partnerships with stakeholders and peers

Identify and secure additional funding sources

4

Nurture all partnerships



TDP Public Outreach and Stakeholder Coordination

- ➤ Public Involvement Plan
 - Approved by FDOT
- ➤ Project Branding
- ➤ Project Website
 - www.sfrtatdp.com
- ➤ Intercept and Online Survey
- Stakeholders
 - Local workforce boards
 - MPOs
 - Local agencies
 - Passengers and the public



5

5

SFRTA ON TRACK

Baseline Conditions



18% to 20% - younger than 18 years old



16% to 24% - older than 65 years old



8% of households - zero-car households



40% households - single-car households



74% drive alone to work



2% take public transportation for work trips



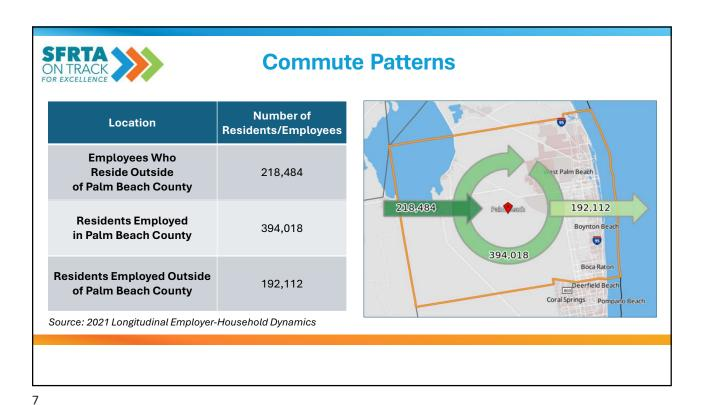
25 to 30 minutes - average travel time to work

Service Area Population (2022)



Source: U.S. Census Bureau, 2022 American Community Survey 5-Year Estimates

6



SFRTA
ON TRACK
FOR EXCELLENCE

Existing Transit Services

➤SFRTA / Tri-Rail

- Facilities
- Operations and Services
 - · Commuter Rail
 - Ride Partner Service
- Fare Policy

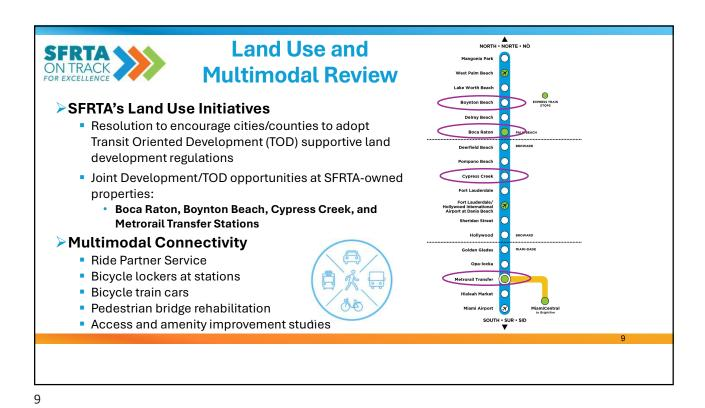
▶ Other Transit Agencies

- DTPW, BCT, Palm Tran
 - Overview of Operations and Services
 - Connections to Tri-Rail

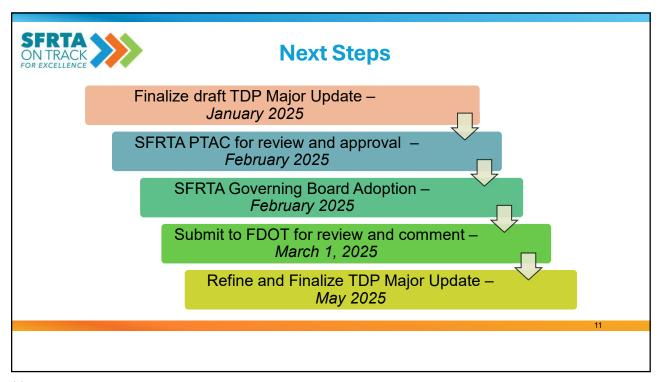
≻Municipalities

- Connections to Tri-Rail
- **≻**Brightline











Summary Points of the October 31, 2024 Governing Board Meeting

PDFs of the agenda, backup materials, and presentations as well as audio and video recordings are available at PalmBeachTPA.org/Board.

Approved Minutes – The Board approved minutes for the September 19, 2024 Board meeting and the September 19, 2024 Executive Committee meeting.

Approved Technical Advisory Committee (TAC) Appointments – The Board approved the appointment of Gionni Gallier as the City of Greenacres TAC Representative.

Approved Citizens Advisory Committee (CAC) Appointments – The Board approved the appointment of Alex Freeman as the City of Riviera Beach Representative, Johnnie Tieche as the Village of Palm Springs Representative, and Tay Gaines as the Port of Palm Beach Representative.

Approved CAC Renewals – The Board approved the renewal of Jim Knight as the Palm Beach County District 4 Representative and Albert Richwagen as the City of Delray Beach Representative.

Adopted TPA Resolution 2024-21 – The Board approved a resolution approving a FDOT MOU with the TPA for administrative disposition of assets and termination of four (4) interlocal agreements for administrative services.

Approved Third Amendment to the Executive Director – The Board approved a third amendment to the Executive Director's Employment Agreement.

Adopted TPA Resolution 2024-22 – The Board approved a resolution approving Amendment #1 to the TPA's Fiscal Year 25-26 Unified Planning Work Program.

Adopted 2025 Transportation Alternative (TA) Program Guidelines – The Board approved the 2025 TA Program Guidelines.

Vision 2050 Long Range Transportation Plan (LRTP) Draft – TPA consultant presented the Draft 2050 LRTP.

Partner Agency Updates – SFRTA Executive Director, Dave Dech, provided an update on Tri-Rail.



Project Scheduling Report – November 2024 Phases occurring within the next 90 days Palm Beach TPA & FDOT District 4

The purpose of this report is to ensure stakeholders are aware of upcoming activities for each project to allow for increased input. The TPA has consolidated the FDOT report to focus on TPA priorities and scheduling activities that are occurring within the next 90 days. The full list of scheduling activities is described below.

Scheduled Activity	Description
Multimodal Scoping Checklist (MMSC)	FDOT's Office of Modal Development (OMD) notifies impacted agencies to enter comments about the project scope. The local agency can confirm or discuss context class, minor comments about multimodal features.
Resolution from Agency (for Off-System Projects Only)	If an off-system project is administered by FDOT, the local agency's governing board must pass a resolution endorsing FDOT's delivery of the project.
Review of Scope with Agency	Meet with local agency to review and confirm scope prior to FDOT advertising for consultant acquisition.
Execution Date (Design)	FDOT Design starts.
Project Kickoff Meeting	FDOT Design Team coordinates with local agency. Contact the FDOT project manager for date/time/location of the meeting.
Initial Field Review	Field Review meeting. Typically occurs at the project site.
Initial Engineering	30% plans to reviewers. Stakeholders provide review and feedback on the approved Typical Section.
Public Information Workshop	Tentative date to conduct a public information workshop. Date may differ than final workshop date.
Constructability Plans	60% plans to reviewers. At this time most of the Design is complete, no scope discussion, review focuses on items to be constructed, their construction impacts, and materials to be used.
Plans Specification and Estimates (PSE) Meeting	FDOT PM arranges field review with all reviewers to evaluate the final engineering plans with respect to actual field conditions.
Biddability Plans to Reviewers	90% plans. At this time, Design is complete. Verifying quantities and pay items.
Production	100% plans. Plans are complete.
Local Agency Program (LAP) Commitment	Agency and FDOT commits the project funds and budget to the Legislature and the Governor's office.
Letting	Bids are opened and the apparent low bid contract is determined. Construction typically begins 4 to 6 months after letting.
Construction Notice to Proceed (NTP)	Construction starts. Construction dates for FDOT administered projects can be found through the FDOT Operations Center.

For more information on a project, please contact the FDOT District 4 office at 954.486.1400 and ask to be transferred to the FDOT Project Manager for the specific project. For the FDOT copy of the report with the full project schedule, contact Claudette DeLosSantos at Claudette.DeLosSantos@dot.state.fl.us or 954.777.4208.

Please note, the dates shown in this report are a snapshot and dates can change frequently. Updated reports are requested monthly from FDOT.

1378681 SOUTHERN BLVD/SR-80 AT SR-7/US-441 ADD TURN LANE(S) FDOT Public Information 11/25/26	100100	medding Report Milestotics William the flexi 70 c	iays		Ropoli as of 1	1/22/202
4378681 SOUTHERN BLVD/SR-80 AT SR-7/US-441 ADD TURN LANE(S) FDOT Public Information 17/25/26 Workshop 17/25/26 Wor	FM #	Location	Type of Work			Date
APTROBES SOUTHERN BLYD/SR-80 AT SR-7/US-441 ADD TURN LANNE(S) FOOT Biddability 12/5/25	IS Capa	city				
2319321 195 AT GATEWAY BLVD INTERCHANGE - ADD FDOT Morkshop 1/2/20 Morks	4378681	SOUTHERN BLVD/SR-80 AT SR-7/US-441	ADD TURN LANE(S)	FDOT		11/25/202
LANES Workshop	4378681	SOUTHERN BLVD/SR-80 AT SR-7/US-441	ADD TURN LANE(S)	FDOT	Biddability	12/5/2024
4383866 US-1/BROADWAY AVE FROM 25TH ST TO 42ND ST TRAFFIC OPS FDOT Initial Field Review 11/26/2	2319321	I-95 AT GATEWAY BLVD		FDOT		1/1/2025
TAPPOVEMENT	Najor Pro	ojects				
COUNTY 4513801 STUDY ASSASS US-1 FROM CAMINO REAL RD TO NE 8TH ST/MIZNER BLVD BINE LANE/SIDEWALK ASSASS US-1 FROM CAMINO REAL RD TO NE 8TH ST/MIZNER BLVD BINE LANE/SIDEWALK BINE BIRE BRANT BRIDGE CONNECTOR FROM LINDELL BLVD TO BRANT CANE/SIDEWALK BINE BRANT BRIDGE CONNECTOR FROM LINDELL BLVD TO BRANT CANE/SIDEWALK BRIDGE BRANT BRIDGE CONNECTOR FROM BINKS FOREST DR TO WELLINGTON TRACE BRIDGE BRANT BRIDGE CONNECTOR FROM BINKS FOREST DR TO WELLINGTON TRACE BRIDGE	4383866	US-1/BROADWAY AVE FROM 25TH ST TO 42ND ST		FDOT	Initial Field Review	11/26/202
4383865 US-1 FROM CAMINO REAL RD TO NE 8TH ST/MIZNER BLVD BINKE LANE/SIDEWALK FDOT Constructability Plans 1/31/2C COCAI Initia dives Program 4415861 BRANT BRIDGE CONNECTOR FROM LINDELL BLVD TO BRANT BINKE LANE/SIDEWALK LANE/SIDEWALK BRIDGE CONNECTOR FROM LINDELL BLVD TO BRANT BINKE LANE/SIDEWALK LANE/SIDEWALK WELLINGTON TRACE 4460861 CRESTHAVEN BLVD FROM JOG RD TO S MILITARY TRL BINKE LANE/SIDEWALK COUNTY 4482991 GREENBRIER BLVD FROM AERO CLUB DR TO GREENVIEW LANE/SIDEWALK COUNTY 4482991 GREENBRIER BLVD FROM AERO CLUB DR TO GREENVIEW LANE/SIDEWALK COUNTY 4482991 BRANT BRIDGE CONNECTOR FROM LINDELL BLVD TO BRANT BINKE WELLINGTON Production 1/6/20 COUNTY 4482991 BRANT BRIDGE CONNECTOR FROM LINDELL BLVD TO BRANT BINKE AND SINCE WELLINGTON PRODUCTION 1/6/20 COUNTY 4490051 BURNS RD FROM NORTH MILITARY TRL TO ALERNATE ALA BINKE BASED AND SINCE WELLINGTON PRODUCTION 1/6/20 COUNTY 4490061 C-8 CANAL FROM SPANISH RIVER ROAD TO S. OCEAN BINKE PATH/TRAIL PALM BEACH COUNTY 4490061 C-8 CANAL FROM SPANISH RIVER ROAD TO S. OCEAN BINKE PATH/TRAIL PALM BEACH KIKOFI Meeting 1/23/20 COUNTY 4490061 C-8 CANAL FROM SPANISH RIVER ROAD TO S. OCEAN BINKE PATH/TRAIL PALM BEACH KIKOFI Meeting 2/20/20 COUNTY 452991 SPRUCE AVENUE FROM 36TH STREET TO 40TH STREET SIDEWALK WEST PALM KIKOFI Meeting 2/20/20 COUNTY 452991 SPRUCE AVENUE FROM 36TH STREET TO 40TH STREET SIDEWALK BEACH FOOT CONSTRUCTABILITY Plans 11/26/2 MAPPOVEMENT STREED TO A STRIBLING WAY 452991 SPRUCE AVENUE FROM 56TH STREET TO 40TH STREET SIDEWALK BEACH FOOT CONSTRUCTABILITY Plans 11/26/2 MAPPOVEMENT STREET SIDEWALK SECOND FOOT CONSTRUCTABILITY Plans 12/3/20 COUNTY SECOND FOOT SECOND S	4515792		TRAFFIC SIGNALS	FDOT	Constructability Plans	12/9/202
COOL I Initial City Program 4415861 BRANT BRIDGE CONNECTOR FROM LINDELL BLVD TO BRANT BRIDGE 4460821 GREENVIEW SHORES FROM BINKS FOREST DR TO BIKE LANE/SIDEWALK WELLINGTON Production 1/6/20 WELLINGTON TRACE 4460861 CRESTHAVEN BLVD FROM JOG RD TO S MILITARY TRL 4482991 GREENBRIER BLVD FROM JOG RD TO S MILITARY TRL BIKE LANE/SIDEWALK COUNTY 4482991 GREENBRIER BLVD FROM AERO CLUB DR TO GREENVIEW BIKE LANE/SIDEWALK COUNTY 4415861 BRANT BRIDGE CONNECTOR FROM LINDELL BLVD TO BRANT BRIDGE CONNECTOR FROM LINDELL BLVD TO BRANT LANE/SIDEWALK 4415861 BRANT BRIDGE CONNECTOR FROM LINDELL BLVD TO BRANT LANE/SIDEWALK 4415861 BRANT BRIDGE CONNECTOR FROM LINDELL BLVD TO BRANT LANE/SIDEWALK 4415861 BRANT BRIDGE CONNECTOR FROM LINDELL BLVD TO BRANT LANE/SIDEWALK 4415861 BRANT BRIDGE CONNECTOR FROM LINDELL BLVD TO BRANT LANE/SIDEWALK 4415861 BRANT BRIDGE CONNECTOR FROM LINDELL BLVD TO BRANT LANE/SIDEWALK 4415861 BRANT BRIDGE CONNECTOR FROM LINDELL BLVD TO BRANT LANE/SIDEWALK 4415861 BRANT BRIDGE CONNECTOR FROM LINDELL BLVD TO BRANT LANE/SIDEWALK 4415861 BRANT BRIDGE CONNECTOR FROM LINDELL BLVD TO BRANT LANE/SIDEWALK 4415861 BRANT BRIDGE CONNECTOR FROM LINDELL BLVD TO BRANT LANE/SIDEWALK 4415861 BRANT BRIDGE CONNECTOR FROM LINDELL BLVD TO BRANT LANE/SIDEWALK 4415861 BRANT BRIDGE CONNECTOR FROM LINDELL BLVD TO ALERNATE ALA 4520051 BURNS RD FROM NORTH MILITARY TRL TO ALERNATE ALA 4520901 CAMBON REAL FROM SPANISH RIVER ROAD TO S. OCEAN 4520901 SPRUCE AVENUE FROM SFANISH RIVER ROAD TO S. OCEAN 4521091 SPRUCE AVENUE FROM 36TH STREET TO 40TH STREET 451041 OKEECHOBEE BLVD/SR-704 AT MILITARY TRL/SR-809 11056 BULLEVARD 4521091 SPRUCE AVENUE FROM ASTREET TO 40TH STREET 1106 BURNAN BLVD 1107 CONSTRUCTED LOCAL PROME LAKEVIEW AVE TO LIGHTING 1107 CRECHOLORS LOCAL PROME LAKEVIEW AVE TO LIGHTING 1107 CO	4513801			FDOT	Agency Scope Review	12/26/202
445861 BRANT BRIDGE CONNECTOR FROM LINDELL BLVD TO BRANT BRISE RORGENVIEW SHORES FROM BINKS FOREST DR TO WELLINGTON TRACE 4460821 GREENVIEW SHORES FROM BINKS FOREST DR TO WELLINGTON TRACE 4460861 CRESTHAVEN BLVD FROM JOG RD TO S MILITARY TRI. BIKE LANE/SIDEWALK 4460861 CRESTHAVEN BLVD FROM JOG RD TO S MILITARY TRI. BIKE LANE/SIDEWALK 4482991 GREENBRIER BLVD FROM AERO CLUB DR TO GREENVIEW SHORES BLVD SHORES BLVD BROM AERO CLUB DR TO GREENVIEW LANE/SIDEWALK 4415861 BRANT BRIDGE CONNECTOR FROM LINDELL BLVD TO BRANT BIKE LANE/SIDEWALK 4415861 BRANT BRIDGE CONNECTOR FROM LINDELL BLVD TO BRANT BRIGGE CONNECTOR FROM LINDELL BLVD TO SUBJECT BRIGGE CONNECTOR FROM STATES FROM THE FROM THE FROM THE FROM STATES FROM THE FROM STATES FROM THE FROM	4383865	US-1 FROM CAMINO REAL RD TO NE 8TH ST/MIZNER BLVD		FDOT	Constructability Plans	1/31/202
BRIDGE 4460821 GREENVIEW SHORES FROM BINKS FOREST DR TO BIKE LLANE/SIDEWALK 4460861 CRESTHAVEN BLVD FROM JOG RD TO S MILITARY TRL 4460861 GREENBRIER BLVD FROM JOG RD TO S MILITARY TRL BIKE LLANE/SIDEWALK 4482991 GREENBRIER BLVD FROM AERO CLUB DR TO GREENVIEW SHORES BLVD 4482991 BIKE BIKE LANE/SIDEWALK 4482991 BIKE BIKE LANE/SIDEWALK 4482991 BIKE BIKE LANE/SIDEWALK 4482991 BIKE LANE/SIDEWALK 4490051 BURNS RD FROM NORTH MILITARY TRL TO ALERNATE A1A 4490051 BURNS RD FROM NORTH MILITARY TRL TO ALERNATE A1A 4530021 CAMINO REAL FROM SPANISH RIVER ROAD TO S. OCEAN BOULEVARD 4490061 C-8 CANAL FROM CR-892/ FOREST HILL BOULEVARD TO BIKE PATH/TRAIL 4520991 SPRUCE AVENUE FROM 36TH STREET TO 40TH STREET SIDEWALK BEST PALM BEACH COUNTY 4520991 SPRUCE AVENUE FROM 36TH STREET TO 40TH STREET SIDEWALK BEST PALM BEACH COUNTY 4520991 SPRUCE AVENUE FROM 36TH STREET TO 40TH STREET SIDEWALK BEST PALM BEACH COUNTY 4520991 SPRUCE AVENUE FROM 36TH STREET TO 40TH STREET SIDEWALK BEST PALM BEACH COUNTY 4520991 SPRUCE AVENUE FROM 36TH STREET TO 40TH STREET SIDEWALK BEST PALM BEACH COUNTY 4521471 OKEECHOBEE BLVD/SR-704 AT MILITARY TRL/SR-809 INTERSECTION IMPROVEMENT FDOT CONSTRUCTION 4521471 SR-5/SOUTH QUADRILLE BLVD FROM LAKEVIEW AVE TO BOAD SANYAN BLVD 4492791 OKEECHOBEE BLVD/SR-704 FROM RIVERWALK BLVD TO N LIGHTING FDOT CONSTRUCTION LETTING 1/3/20 4521471 SR-5/SOUTH QUADRILLE BLVD FROM LAKEVIEW AVE TO DOG ROAD 4521471 SR-5/SOUTH QUADRILLE BLVD FROM LAKEVIEW AVE TO DOG ROAD 4521471 SR-5/SOUTH QUADRILLE BLVD FROM LAKEVIEW AVE TO DOG ROAD 4521471 SR-5/SOUTH QUADRILLE BLVD FROM LAKEVIEW AVE TO DOG ROAD 4521471 SR-5/SOUTH QUADRILLE BLVD FROM LAKEVIEW AVE TO DOG ROAD 4521471 SR-5/SOUTH QUADRILLE BLVD FROM LAKEVIEW AVE TO DOG ROAD 4521471 SR-5/SOUTH QUADRILLE BLVD FROM LAKEVIEW AVE TO DOG ROAD 4531471 SR-5/SOUTH GUADRILLE BLVD FROM LAKEVIEW AVE TO DOG ROAD 4531471 SR-5/SOUTH GUADRILLE BLVD FR	ocal Init	iatives Program				
WELLINGTON TRACE 4460861 CRESTHAVEN BLYD FROM JOG RD TO S MILITARY TRL 4462991 GREENBRIER BLYD FROM AFRO CLUB DR TO GREENVIEW SHORES BLYD 4415861 BRANT BRIDGE CONNECTOR FROM LINDELL BLYD TO BRANT BRIDGE 4415861 BRANT BRIDGE CONNECTOR FROM LINDELL BLYD TO BRANT BRIDGE 4415861 BRANT BRIDGE CONNECTOR FROM LINDELL BLYD TO BRANT BRIDGE 4415861 BRANT BRIDGE CONNECTOR FROM LINDELL BLYD TO BRANT BRIDGE 4415861 BRANT BRIDGE CONNECTOR FROM LINDELL BLYD TO BRANT BRIDGE 4415861 BRANT BRIDGE CONNECTOR FROM LINDELL BLYD TO BRANT BRIDGE 4415861 BRANT BRIDGE CONNECTOR FROM LINDELL BLYD TO BRANT BRIDGE 4415861 BRANT BRIDGE CONNECTOR FROM LINDELL BLYD TO BRANT BRIDGE 4415861 BRANT BRIDGE CONNECTOR FROM LINDELL BLYD TO BRANT BRIDGE 4415861 BRANT BRIDGE CONNECTOR FROM LINDELL BLYD TO BRANT BRIDGE 4415861 BRANT BRIDGE CONNECTOR FROM LINDELL BLYD TO BRANT BRIDGE 4415861 BRANT BRIDGE CONNECTOR FROM LINDELL BLYD TO ALERNATE A1A BREATH/TRAIL PALM BEACH COUNTY COUNTY 4510001 C-8 CANAL FROM SPANISH RIVER ROAD TO S. OCEAN BRIKE PATH/TRAIL BRIKE PATH/TRAIL PALM BEACH COUNTY COUNT	4415861			DELRAY BEACH	Production	12/2/2024
448291 GREENBRIER BLVD FROM AERO CLUB DR TO GREENVIEW 448291 SHORES BLVD 4415861 BRANT BRIDGE CONNECTOR FROM LINDELL BLVD TO BRANT BRIDGE CONNECTOR FROM LAP Commitment 1/3/20. GAMINO REAL FROM SPANISH RIVER ROAD TO S. OCEAN BIKE PATH/TRAIL PALM BEACH COUNTY COUNTY COUNTY BOULEVARD COUNTY BRULL BROWLEVARD TO STRIBLING WAY BEACH COUNTY BROWLEVARD COUNTY STRIBLING WAY BEACH COUNTY COUNTY BROWLEVARD TO STRIBLING WAY BEACH BRANT BRIDGE CONNECTOR FROM 36TH STREET TO 40TH STREET SIDEWALK BEACH BROWLEVARD TO STRIBLING WAY BEACH BROWLEVARD TO STRIBLING WAY BEACH BROWLEVARD TO STRIBLING WAY BEACH BROWLEVARD TO SEACH BROWLEVARD FOOT CONSTRUCTABILITY Plans 1/26/20 A49291 PS RAMP IMPROVEMENTS AT OKEECHOBEE BLVD/SR-706; OVERLAY PGG BLVD/SR-706; INDIANTOWN RD/SR-706 OVERLAY BROWLEVARD FOOT CONSTRUCTABILITY Plans 1/26/20 BANYAN BLVD BRANYAN BLVD COUNTY BROWLEVARD FOOT CONSTRUCTABILITY Plans 1/2/3/20 BANYAN BLVD COUNTY BROWLEVARD FROM LAKEVIEW AVE TO LIGHTING FOOT CONSTRUCTABILITY Plans 1/2/3/20 A492791 OKECCHOBEE BLVD/SR-704 FROM RIVERWALK BLVD TO N LIGHTING FOOT PRODUCTION 1/6/20 BANYAN BLVD SHAPP STAND AND AND STANDAY BLVD FROM LAKEVIEW AVE TO LIGHTING FOOT PRODUCTION 1/6/20 BANYAN BLVD SHAPP STANDAY BROWLEVARD FROM LAKEVIEW AVE TO LIGHTING FOOT PRODUCTION 1/6/20 BANYAN BLVD SHAPP STANDAY BROWLEVARD FROM LAKEVIEW AVE TO LIGHTING FOOT PRODUCTION 1/6/20 BANYAN BLVD SHAPP STANDAY BROWLEVARD FROM LAKEVIEW AVE TO LIGHTING FOOT EXECUTION BROWLEVARD FROM LAKEVIEW AVE TO BANYAN BLVD FROM LAKEVIEW AVE TO LIGHTING FOOT FROM CICHER BROWLEVARD FROM LAKEVIEW AVE	4460821			WELLINGTON	Production	1/6/2025
SHORES BLVD LANE/SIDEWALK 441581 BRANT BRIDGE CONNECTOR FROM LINDELL BLVD TO BRANT BIKE LANE/SIDEWALK A490051 BURNS RD FROM NORTH MILITARY TRL TO ALERNATE A1A BIKE PATH/TRAIL BURNS RD FROM NORTH MILITARY TRL TO ALERNATE A1A BIKE PATH/TRAIL COUNTY 4490051 CAMINO REAL FROM SPANISH RIVER ROAD TO S. OCEAN BOULEVARD BOULEVARD BOULEVARD COUNTY 4490061 C-8 CANAL FROM CR-892/ FOREST HILL BOULEVARD TO STRIBLING WAY 452991 SPRUCE AVENUE FROM 36TH STREET TO 40TH STREET 5IDEWALK BEACH BEACH BEACH COUNTY WEST PALM BEACH Kickoff Meeting 2/20/20 2/3/20 2/20/20	4460861	CRESTHAVEN BLVD FROM JOG RD TO S MILITARY TRL			Production	1/6/2025
CONSPOND A LIFE TO THE PROPERTY OF THE PROPERY OF THE PROPERTY OF THE PROPERTY OF THE PROPERTY OF THE PROPERTY	4482991			WELLINGTON	Production	1/6/2025
490051 BURNS RD FROM NORTH MILITARY TRL TO ALERNATE A1A BIKE PATH/TRAIL PALM BEACH CARDENS 4530021 CAMINO REAL FROM SPANISH RIVER ROAD TO S. OCEAN BULE PATH/TRAIL COUNTY 4490061 C-8 CANAL FROM CR-892/ FOREST HILL BOULEVARD TO STRIBLING WAY 4529991 SPRUCE AVENUE FROM 36TH STREET TO 40TH STREET 5IDEWALK WEST PALM Kickoff Meeting 2/20/20 5TRIBLING WAY 4510841 OKEECHOBEE BLVD/SR-704 AT MILITARY TRL/SR-809 INTERSECTION IMPROVEMENT 490801 I-95 RAMP IMPROVEMENTS AT OKEECHOBEE BLVD/SR-704; SKID HAZARD PGA BLVD/SR-786; INDIANTOWN RD/SR-706 4531471 SR-5/SOUTH QUADRILLE BLVD FROM LAKEVIEW AVE TO BANYAN BLVD 452991 OKEECHOBEE BLVD/SR-704 FROM RIVERWALK BLVD TO N IGHTING FDOT Constructability Plans 12/31/21 5R-9/1-95 FR N OF SR-704/OKEECHOBEE BLVD TO S OF SR- LANDSCAPING FDOT CONSTRUCTABILITY Plans 12/31/21 4531471 SR-5/SOUTH QUADRILLE BLVD FROM LAKEVIEW AVE TO BANYAN BLVD 4522921 SR-9/1-95 FR N OF SR-704/OKEECHOBEE BLVD TO S OF SR- LANDSCAPING FDOT CONSTRUCTABILITY Plans 12/31/21 4531471 SR-5/SOUTH QUADRILLE BLVD FROM LAKEVIEW AVE TO LIGHTING FDOT CONSTRUCTABILITY Plans 12/31/21 4531471 SR-5/SOUTH QUADRILLE BLVD FROM LAKEVIEW AVE TO LIGHTING FDOT Production 1/6/20. 4531471 SR-5/SOUTH QUADRILLE BLVD FROM LAKEVIEW AVE TO LIGHTING FDOT Production 1/6/20. 4531471 SR-5/SOUTH QUADRILLE BLVD FROM LAKEVIEW AVE TO LIGHTING FDOT Kickoff Meeting 1/7/20. 4531471 SR-5/SOUTH QUADRILLE BLVD FROM LAKEVIEW AVE TO LIGHTING FDOT Kickoff Meeting 1/7/20. 4531481 SR-708/BLUE HERON BOULEVARD FROM WEST OF I-95 TO WEST OF GARDEN ROAD 4531441 SYSTEMATIC RAMP SAFETY ANALYSIS- I-95 RAMPS; PALM SKID HAZARD FDOT Initial Field Review 1/15/20.	4415861			DELRAY BEACH	LAP Commitment	2/7/2025
4530021 CAMINO REAL FROM SPANISH RIVER ROAD TO S. OCEAN BUKE PATH/TRAIL COUNTY 4490061 C-8 CANAL FROM CR-892/ FOREST HILL BOULEVARD TO STRIBLING WAY 452991 SPRUCE AVENUE FROM 36TH STREET TO 40TH STREET SIDEWALK WEST PALM BEACH BEACH STRIBLING WAY 452991 OKEECHOBEE BLVD/SR-704 AT MILITARY TRL/SR-809 INTERSECTION IMPROVEMENT 4492801 I-95 RAMP IMPROVEMENTS AT OKEECHOBEE BLVD/SR-704; PGA BLVD/SR-786; INDIANTOWN RD/SR-706 4531471 SR-5/SOUTH QUADRILLE BLVD FROM LAKEVIEW AVE TO BANYAN BLVD DIGG ROAD 4522921 SR-9/I-95 FR N OF SR-704/OKEECHOBEE BLVD TO S OF SR-706/INDIANTOWN RD 4475541 US-1/SR-5/BROADWAY AVE FROM 45TH ST TO 59TH ST LIGHTING FDOT Production 1/6/20 4531471 SR-5/SOUTH QUADRILLE BLVD FROM LAKEVIEW AVE TO LIGHTING FDOT Letting 1/3/20 4575541 US-1/SR-5/BROADWAY AVE FROM 45TH ST TO 59TH ST LIGHTING FDOT Production 1/6/20 4531471 SR-5/SOUTH QUADRILLE BLVD FROM LAKEVIEW AVE TO LIGHTING FDOT PRODUCTION 1/6/20 4531471 SR-5/SOUTH QUADRILLE BLVD FROM LAKEVIEW AVE TO LIGHTING FDOT PRODUCTION 1/6/20 4531471 SR-5/SOUTH QUADRILLE BLVD FROM LAKEVIEW AVE TO LIGHTING FDOT PRODUCTION 1/6/20 4531471 SR-5/SOUTH QUADRILLE BLVD FROM LAKEVIEW AVE TO LIGHTING FDOT PRODUCTION 1/6/20 4531481 SR-5/SOUTH QUADRILLE BLVD FROM LAKEVIEW AVE TO LIGHTING FDOT Execution Date (Design) 1/10/20 4531481 SR-5/SOUTH QUADRILLE BLVD FROM LAKEVIEW AVE TO LIGHTING FDOT Execution Date (Design) 1/10/20 4531481 SR-5/SOUTH QUADRILLE BLVD FROM LAKEVIEW AVE TO LIGHTING FDOT Execution Date (Design) 1/10/20 4531481 SR-5/SOUTH QUADRILLE BLVD FROM LAKEVIEW AVE TO LIGHTING FDOT Execution Date (Design) 1/10/20 4531481 SR-5/SOUTH QUADRILLE BLVD FROM LAKEVIEW AVE TO LIGHTING FDOT Execution Date (Design) 1/10/20	ransport	ation Alternatives Program				
BOULEVARD C-8 CANAL FROM CR-892/ FOREST HILL BOULEVARD TO STRIBLING WAY 452991 \$PRUCE AVENUE FROM 36TH STREET TO 40TH STREET SIDEWALK WEST PALM Kickoff Meeting BEACH STRIBLING WAY 4510841 OKEECHOBEE BLVD/SR-704 AT MILITARY TRL/SR-809 INTERSECTION IMPROVEMENT 4492801 I-95 RAMP IMPROVEMENTS AT OKEECHOBEE BLVD/SR-704; OVERLAY 451047 SR-5/SOUTH QUADRILLE BLVD FROM LAKEVIEW AVE TO BANYAN BLVD 4529291 OKEECHOBEE BLVD/SR-704 FROM RIVERWALK BLVD TO N LIGHTING FDOT Constructability Plans 12/31/21 OKEECHOBEE BLVD/SR-704 FROM RIVERWALK BLVD TO N LIGHTING FDOT CONSTRUCTABILITY Plans 12/31/21 OKEECHOBEE BLVD/SR-704 FROM RIVERWALK BLVD TO N LIGHTING FDOT CONSTRUCTABILITY Plans 12/31/21 OKEECHOBEE BLVD/SR-704 FROM RIVERWALK BLVD TO N LIGHTING FDOT CONSTRUCTABILITY Plans 12/31/21 OKEECHOBEE BLVD/SR-704 FROM RIVERWALK BLVD TO N LIGHTING FDOT CONSTRUCTABILITY Plans 12/31/21 OKEECHOBEE BLVD/SR-704 FROM 45TH ST TO 59TH ST LIGHTING FDOT Production 1/6/20 CHAPTS 14/31/21 OKEECHOBEE BLVD/SR-704 FROM 45TH ST TO 59TH ST LIGHTING FDOT ROAD 1/6/20 CHAPTS 14/31/21 OKE CANDED TO STANDARD STANDARD BLVD FROM LAKEVIEW AVE TO BANYAN BLVD FROM LAKEVIEW AVE TO BANYAN BLVD FROM BLVD FROM LAKEVIEW AVE TO LIGHTING FDOT KICKOff Meeting 1/7/20 CHAPTS 1/7/20 CH	4490051	BURNS RD FROM NORTH MILITARY TRL TO ALERNATE A1A	BIKE PATH/TRAIL		LAP Commitment	1/3/2025
STRIBLING WAY 4529991 SPRUCE AVENUE FROM 36TH STREET TO 40TH STREET SIDEWALK WEST PALM BEACH Kickoff Meeting 2/20/20 SPRUCE AVENUE FROM 36TH STREET TO 40TH STREET SIDEWALK WEST PALM BEACH Kickoff Meeting 2/20/20 SPRUCE AVENUE FROM 36TH STREET TO 40TH STREET SIDEWALK WEST PALM BEACH Kickoff Meeting 2/20/20 SPRUCE AVENUE FROM 36TH STREET TO 40TH STREET SIDEWALK WEST PALM BEACH Kickoff Meeting 2/20/20 Constructability Plans 11/26/20 IMPROVEMENT FDOT Production 12/2/20 SKID HAZARD OVERLAY FDOT Production 12/2/20 SR-5/SOUTH QUADRILLE BLVD FROM LAKEVIEW AVE TO BANYAN BLVD LIGHTING FDOT Constructability Plans 12/31/20 SR-9/I-95 FR N OF SR-704/OKEECHOBEE BLVD TO S OF SR- 1/06/INDIANTOWN RD SR-9/I-95 FR N OF SR-704/OKEECHOBEE BLVD TO S OF SR- 1/06/INDIANTOWN RD LIGHTING FDOT Production 1/6/20 SR-5/SOUTH QUADRILLE BLVD FROM LAKEVIEW AVE TO BANYAN BLVD LIGHTING FDOT FROM Production 1/6/20 SR-5/SOUTH QUADRILLE BLVD FROM LAKEVIEW AVE TO BANYAN BLVD SR-5/SOUTH QUADRILLE BLVD FROM LAKEVIEW AVE TO BANYAN BLVD SR-5/SOUTH QUADRILLE BLVD FROM LAKEVIEW AVE TO BANYAN BLVD SR-708/BLUE HERON BOULEVARD FROM WEST OF I-95 TO WEST OF GARDEN ROAD SKID HAZARD FDOT Initial Field Review 1/15/20 II/10/20	4530021		BIKE PATH/TRAIL		Kickoff Meeting	1/23/202
HEACH Constructability Plans 11/26/20 12/21/20	4490061		BIKE PATH/TRAIL	WELLINGTON	Production	2/3/2025
4510841 OKEECHOBEE BLVD/SR-704 AT MILITARY TRL/SR-809 INTERSECTION IMPROVEMENT 4492801 I-95 RAMP IMPROVEMENTS AT OKEECHOBEE BLVD/SR-704; SKID HAZARD PGA BLVD/SR-786; INDIANTOWN RD/SR-706 OVERLAY 4531471 SR-5/SOUTH QUADRILLE BLVD FROM LAKEVIEW AVE TO BANYAN BLVD 4492791 OKEECHOBEE BLVD/SR-704 FROM RIVERWALK BLVD TO N LIGHTING FDOT Constructability Plans 12/31/20 DG ROAD 4522921 SR-9/I-95 FR N OF SR-704/OKEECHOBEE BLVD TO S OF SR-706/INDIANTOWN RD 4475541 US-1/SR-5/BROADWAY AVE FROM 45TH ST TO 59TH ST LIGHTING FDOT Production 1/6/20 DANYAN BLVD 4531471 SR-5/SOUTH QUADRILLE BLVD FROM LAKEVIEW AVE TO BANYAN BLVD 4531471 SR-5/SOUTH QUADRILLE BLVD FROM LAKEVIEW AVE TO BANYAN BLVD 4531481 SR-708/BLUE HERON BOULEVARD FROM WEST OF I-95 TO WEST OF GARDEN ROAD 4531441 SYSTEMATIC RAMP SAFETY ANALYSIS- I-95 RAMPS; PALM SKID HAZARD FDOT Initial Field Review 1/15/20	4529991	SPRUCE AVENUE FROM 36TH STREET TO 40TH STREET	SIDEWALK		Kickoff Meeting	2/20/202
IMPROVEMENT 4492801 I-95 RAMP IMPROVEMENTS AT OKEECHOBEE BLVD/SR-704; SKID HAZARD FDOT Production 12/2/20 PGA BLVD/SR-786; INDIANTOWN RD/SR-706 OVERLAY 4531471 SR-5/SOUTH QUADRILLE BLVD FROM LAKEVIEW AVE TO BANYAN BLVD 4492791 OKEECHOBEE BLVD/SR-704 FROM RIVERWALK BLVD TO N LIGHTING FDOT Constructability Plans 12/31/20 PGA PI-95 FR N OF SR-704/OKEECHOBEE BLVD TO S OF SR-106/INDIANTOWN RD 4522921 SR-9/I-95 FR N OF SR-704/OKEECHOBEE BLVD TO S OF SR-106/INDIANTOWN RD 4475541 US-1/SR-5/BROADWAY AVE FROM 45TH ST TO 59TH ST LIGHTING FDOT Production 1/6/20 PGA PI-95 FR N OF SR-708/BLUE HERON BOULEVARD FROM WEST OF I-95 TO WEST OF GARDEN ROAD 4531441 SYSTEMATIC RAMP SAFETY ANALYSIS- I-95 RAMPS; PALM SKID HAZARD FDOT Initial Field Review 1/15/20	ther FD	OT & Local Projects				
PGA BLVD/SR-786; INDIANTOWN RD/SR-706 OVERLAY 4531471 SR-5/SOUTH QUADRILLE BLVD FROM LAKEVIEW AVE TO BANYAN BLVD OKEECHOBEE BLVD/SR-704 FROM RIVERWALK BLVD TO N LIGHTING FDOT Constructability Plans 12/31/20 JOG ROAD 4522921 SR-9/I-95 FR N OF SR-704/OKEECHOBEE BLVD TO S OF SR-706/INDIANTOWN RD 4475541 US-1/SR-5/BROADWAY AVE FROM 45TH ST TO 59TH ST LIGHTING FDOT Production 1/6/20 4531471 SR-5/SOUTH QUADRILLE BLVD FROM LAKEVIEW AVE TO BANYAN BLVD 4531481 SR-708/BLUE HERON BOULEVARD FROM WEST OF I-95 TO WEST OF GARDEN ROAD 4531441 SYSTEMATIC RAMP SAFETY ANALYSIS- I-95 RAMPS; PALM SKID HAZARD FDOT Initial Field Review 1/15/20	4510841	OKEECHOBEE BLVD/SR-704 AT MILITARY TRL/SR-809		FDOT	Constructability Plans	11/26/202
BANYAN BLVD 4492791 OKEECHOBEE BLVD/SR-704 FROM RIVERWALK BLVD TO N LIGHTING FDOT Constructability Plans 12/31/20 JOG ROAD 4522921 SR-9/I-95 FR N OF SR-704/OKEECHOBEE BLVD TO S OF SR-706/INDIANTOWN RD 4475541 US-1/SR-5/BROADWAY AVE FROM 45TH ST TO 59TH ST LIGHTING FDOT Production 1/6/20 4475541 SR-5/SOUTH QUADRILLE BLVD FROM LAKEVIEW AVE TO LIGHTING FDOT Kickoff Meeting 1/7/20 BANYAN BLVD 4531481 SR-708/BLUE HERON BOULEVARD FROM WEST OF I-95 TO LIGHTING FDOT Execution Date (Design) 1/10/20 WEST OF GARDEN ROAD 4531441 SYSTEMATIC RAMP SAFETY ANALYSIS- I-95 RAMPS; PALM SKID HAZARD FDOT Initial Field Review 1/15/20	4492801			FDOT	Production	12/2/202
JOG ROAD 4522921 SR-9/I-95 FR N OF SR-704/OKEECHOBEE BLVD TO S OF SR-706/INDIANTOWN RD LEtting 1/3/2005 4475541 US-1/SR-5/BROADWAY AVE FROM 45TH ST TO 59TH ST LIGHTING FDOT Production 1/6/2005 4531471 SR-5/SOUTH QUADRILLE BLVD FROM LAKEVIEW AVE TO LIGHTING FDOT Kickoff Meeting 1/7/2005 4531481 SR-708/BLUE HERON BOULEVARD FROM WEST OF I-95 TO WEST OF GARDEN ROAD 4531441 SYSTEMATIC RAMP SAFETY ANALYSIS- I-95 RAMPS; PALM SKID HAZARD FDOT Initial Field Review 1/15/2005	4531471	•	LIGHTING	FDOT	Execution Date (Design)	12/13/202
706/INDIANTOWN RD 4475541 US-1/SR-5/BROADWAY AVE FROM 45TH ST TO 59TH ST LIGHTING FDOT Production 1/6/20/20/20/20/20/20/20/20/20/20/20/20/20/	4492791	·	LIGHTING	FDOT	Constructability Plans	12/31/202
4531471 SR-5/SOUTH QUADRILLE BLVD FROM LAKEVIEW AVE TO LIGHTING FDOT Kickoff Meeting 1/7/20. 4531481 SR-708/BLUE HERON BOULEVARD FROM WEST OF I-95 TO LIGHTING FDOT Execution Date (Design) 1/10/20. WEST OF GARDEN ROAD 4531441 SYSTEMATIC RAMP SAFETY ANALYSIS- I-95 RAMPS; PALM SKID HAZARD FDOT Initial Field Review 1/15/20.	4522921		LANDSCAPING	FDOT	Letting	1/3/2025
BANYAN BLVD 4531481 SR-708/BLUE HERON BOULEVARD FROM WEST OF I-95 TO LIGHTING FDOT Execution Date (Design) 1/10/20 WEST OF GARDEN ROAD 4531441 SYSTEMATIC RAMP SAFETY ANALYSIS- I-95 RAMPS; PALM SKID HAZARD FDOT Initial Field Review 1/15/20	4475541	US-1/SR-5/BROADWAY AVE FROM 45TH ST TO 59TH ST	LIGHTING	FDOT	Production	1/6/2025
WEST OF GARDEN ROAD 4531441 SYSTEMATIC RAMP SAFETY ANALYSIS- I-95 RAMPS; PALM SKID HAZARD FDOT Initial Field Review 1/15/20	4531471		LIGHTING	FDOT	Kickoff Meeting	1/7/2025
,	4531481		LIGHTING	FDOT	Execution Date (Design)	1/10/202
	4531441	•		FDOT	Initial Field Review	1/15/202

FM #	Location	Type of Work	Lead Agency	Phase Milestone	Date
4484391	BEELINE HWY/SR-710 FROM W OF PARK COMMERCE BLVD TO E OF AVIATION BLVD	RESURFACING	FDOT	Initial Engineering	1/21/2025
4492831	ATLANTIC AVE/SR-806 AT HOMEWOOD BLVD,SR-704 AT HAVERHILL RD	TRAFFIC SIGNAL UPDATE	FDOT	Production	2/3/2025
4531481	SR-708/BLUE HERON BOULEVARD FROM WEST OF I-95 TO WEST OF GARDEN ROAD	LIGHTING	FDOT	Kickoff Meeting	2/3/2025
D&M - Ro	padways				
4476641	SR-15/E MAIN ST FROM S LAKE AVE TO SR-700/CONNORS HWY	RESURFACING	FDOT	Production	12/2/2024
4476621	A1A FROM LINTON BLVD TO E ATLANTIC AVE	RESURFACING	FDOT	Letting	12/6/2024
4484171	SR-A1A/OCEAN BLVD FROM NORTH OF IBIS WAY TO S OF SR-80/SOUTHERN BLVD	RESURFACING	FDOT	Public Information Workshop	12/11/2024
4506841	SR-A1A/OCEAN BLVD BRIDGE# 930060 OVER BOCA INLET	BRIDGE REHABILITATION	FDOT	Kickoff Meeting	12/11/2024
4498341	E CANAL STREET/SR-717 FROM SR-80 TO SE AVE E	RESURFACING	FDOT	Initial Engineering	12/13/2024
4484171	SR-A1A/OCEAN BLVD FROM NORTH OF IBIS WAY TO S OF SR-80/SOUTHERN BLVD	RESURFACING	FDOT	PSE Meeting	12/18/2024
4484371	BOYNTON BEACH BLVD/SR-804 FROM ORCHID GROVE TRL TO WEST OF PALM ISLES DR	RESURFACING	FDOT	Public Information Workshop	12/24/2024
4484171	SR-A1A/OCEAN BLVD FROM NORTH OF IBIS WAY TO S OF SR-80/SOUTHERN BLVD	RESURFACING	FDOT	Biddability	12/27/2024
4484371	BOYNTON BEACH BLVD/SR-804 FROM ORCHID GROVE TRL TO WEST OF PALM ISLES DR	RESURFACING	FDOT	PSE Meeting	12/31/2024
4476601	SR-5/FEDERAL HWY FROM 6TH AVE N TO ARLINGTON RD	RESURFACING	FDOT	Construction Notice to Proceed (NTP)	1/7/2025
4484371	BOYNTON BEACH BLVD/SR-804 FROM ORCHID GROVE TRL TO WEST OF PALM ISLES DR	RESURFACING	FDOT	Biddability	1/9/2025
4498101	LAKE WORTH RD/SR-802 FROM EVERETT COURT TO A STREET	RESURFACING	FDOT	Initial Engineering	1/14/2025
4461791	OKEECHOBEE BLVD/SR-704 FROM TAMARIND AVE TO WEST OF LAKEVIEW AVE	RESURFACING	FDOT	Public Information Workshop	1/14/2025
4484151	US-1/SR-5 FROM BELVEDERE RD TO SR-704/LAKEVIEW AVE	RESURFACING	FDOT	Public Information Workshop	1/15/2025
4484151	US-1/SR-5 FROM BELVEDERE RD TO SR-704/LAKEVIEW AVE	RESURFACING	FDOT	PSE Meeting	1/23/2025
4498321	SR-5/ FEDERAL HWY FROM SR-5/US-1/N DIXIE HWY TO 10TH AVENUE S	RESURFACING	FDOT	Constructability Plans	1/30/2025
4476691	E OCEAN AVE/SR-804 FROM US-1/SR-5 TO A1A	RESURFACING	FDOT	Construction Notice to Proceed (NTP)	1/30/2025
4484151	US-1/SR-5 FROM BELVEDERE RD TO SR-704/LAKEVIEW AVE	RESURFACING	FDOT	Biddability	2/3/2025
4476631	A1A FROM SOUTH OF LAKE AVE TO N OF IBIS WAY	RESURFACING	FDOT	Construction Notice to Proceed (NTP)	2/6/2025
4259608	PALM BEACH COUNTY PUSH-BUTTON CONTRACT FOR SIGNALIZATION	TRAFFIC CONTROL DEVICES/SYSTEM	FDOT	Letting	2/7/2025
4476621	A1A FROM LINTON BLVD TO E ATLANTIC AVE	RESURFACING	FDOT	Construction Notice to Proceed (NTP)	2/18/2025